TULSA METROPOLITAN AREA PLANNING COMMISSION

Meeting No. 2710

November 18, 2015, 1:30 PM 175 East 2nd Street, 2nd Level, One Technology Center Tulsa City Council Chamber

CONSIDER, DISCUSS AND/OR TAKE ACTION ON:

Call to Order:

REPORTS:

Chairman's Report:

Worksession Report:

Director's Report:

- 1. Minutes of October 21, 2015, Meeting No. 2708
- 2. Minutes of November 4, 2015, Meeting No. 2709

CONSENT AGENDA:

All matters under "Consent" are considered by the Planning Commission to be routine and will be enacted by one motion. Any Planning Commission member may, however, remove an item by request.

- 3. <u>LS-20824</u> (Lot-Split) (CD 2) Location: Southwest corner of East 72nd Street South and South Evanston Ave (Related to LS-20825, LC-721, LC-722)
- 4. <u>LS-20825</u> (Lot-Split) (CD 2) Location: West of the southwest corner of East 72nd Street South and South Evanston Avenue (Related to: LS-20824, LC-721, LC-722)
- 5. <u>LC-721</u> (Lot-Combination) (CD 2) Location: Southwest corner of East 72nd Street South and South Evanston Ave (Related to LS-20824, LS-20825, LC-722)
- 6. <u>LC-722</u> (Lot-Combination) (CD 2) Location: South of the southwest corner of East 72nd Street South and South Evanston Ave (Related to LS-20824, LS-20825, LC-721)
- 7. <u>LS-20826</u> (Lot-Split) (County) Location: South of the southwest corner of West 18th Street South and South 155th West Avenue
- 8. <u>LC-723</u> (Lot-Combination) (CD 7) Location: Northwest corner of East 51st Street South and South Mingo Road

- 9. <u>LS-20828</u> (Lot-Split) (CD 2) Location: South and East of the southeast corner of East 71st Street South and South Quincy Avenue
- 10. <u>103 Memorial Center Final Plat</u>, Location: South of the southwest corner of 101st Street South and South Memorial Drive, (CD 8)
- 11. <u>AEP Transmission Services Center Final Plat</u>, Location: South of the southeast corner of East Archer Street and South 145th East Avenue, (CD 6)
- 12. <u>PUD-542-8 John Sanfond Architect</u>, Location: West of the northwest corner of East 86th Street South and South Sheridan Road, requesting a PUD Minor Amendment to reduce front yard setback from 35 feet to 30 feet, **RS-1/PUD-542**, (CD 8)
- 13. <u>PUD-820-2 Eller & Detrich/Lou Reynolds</u>, Location: South and east of southeast corner of South Memorial Drive and East Admiral Place, Requesting a PUD Minor Amendment to modify the building height requirements, **CH/PUD-820**, (CD 3)
- 14. <u>PUD-168-A Eller & Detrich/Lou Reynolds</u>, Location: South of the southeast corner of South Harvard Avenue and East 81st Street South, requesting a PUD Detailed Site Plan for a new car care center, RS-2/OL/CS/PUD-168-A, (CD 8)
- 15. AC-137 MS Consultants, Inc., Location: South of the southeast corner of East Admiral Place and South 145th East Avenue, requesting a Alternative Compliance Landscape Plan to irrigate trees in the street yard by means of slow release water bags in lieu of a permanent underground irrigation system, IL (CD 6)
- 16. <u>PUD-742 Wallace Engineering/Jim Beach</u>, Location: South of the southeast corner of South Elwood Avenue and West 71st Street South, requesting a PUD Detailed Site Plan for a new school, **OL/PUD-742-A**, (CD 2)

CONSIDERATION OF ITEMS REMOVED FROM THE CONSENT AGENDA:

COMPREHENSIVE PLAN PUBLIC HEARINGS:

17. <u>CPA-38 – Eller & Detrich/Andrew Shank</u>, Comprehensive Plan Amendment request to amend Land Use Map change from "New Neighborhood" to "Regional Center" on approximately 76.5 acres located at 9610 South Garnett Road East, (CD 7), Resolution No. 2710:944

PUBLIC HEARINGS:

18. <u>Cadent Park – Minor Subdivision Plat, Location:</u> West of the northwest corner of East 91st Street South and South Yale Avenue, (CD 8) (Continued from October 7, 21, 2015 and November 4, 2015 meetings.) (Staff requests a continuance to December 2, 2015)

- 19. <u>Winchester Park</u> Preliminary Plat, Location: South of 86th Street South, West of South Maybelle Avenue, (CD 2)
- Huntington Park Preliminary Plat, Location: South of the southeast corner of East 41st Street South and South 177th East Avenue, (CD 6)
- 21. <u>Cosmopolitan Apartments</u> Preliminary Plat, Location: Southwest corner of West 17th Street South and South Denver Avenue, (CD 4)
- 22. <u>Barnes Plop</u> Minor Subdivision Plat, Location: West of the southwest corner of East 36th Street North and North Sheridan Road, (CD 3)
- 23. <u>Z-7322 Eller & Detrich/Lou Reynolds</u>, Location: East of southeast corner of East 19th Street South and South Memorial Drive, requesting rezoning from **OL to CS**, (CD 5)
- 24. <u>Z-7323 Gary Hassenflu</u>, Location: East of the northeast corner of South Yale Avenue and East 32nd Street South, requesting rezoning from RS-2/RD to RM-3, (CD 5)
- 25. <u>PUD-437-A Donn E. Fizer</u>, Location: Northeast corner of East 15th Street and South Utica Avenue, requesting a PUD Major Amendment to modify boundary for Development Area A and B, establish new uses and modify bulk and area requirements for each development area, PK/OL/CS/CH/PUD-437 to PK/OL/CS/CH/PUD-437-A, (CD 4)
- 26. <u>CVS-ERWII</u> Minor Subdivision Plat, Location: Northeast corner of South Utica Avenue and East 15th Street, (CD 4) (Staff requests a continuance to December 2, 2015.)

OTHER BUSINESS

- 27. Adopt a resolution of the Tulsa Metropolitan Area Planning Commission recommending approval and adoption by the City of Tulsa of the **Admiral Place Community**Development Project Plan subject to the amendment of the Comprehensive Plan contemplated in the Admiral Place Community Development Project Plan. Resolution No. 2710:943
- 28. Commissioners' Comments

ADJOURN

CD = Council District

NOTE: If you require special accommodation pursuant to the Americans with Disabilities Act, please notify INCOG (918) 584-7526. Exhibits, Petitions, Pictures, etc., presented to the Planning Commission may be received and deposited in case files to be maintained at

Land Development Services, INCOG. Ringing/sound on all <u>cell phones</u> and <u>pagers</u> must be turned off during the Planning Commission.

Visit our website at www.tmapc.org email address: esubmit@incog.org

TMAPC Mission Statement: The Mission of the Tulsa Metropolitan Area Planning Commission (TMAPC) is to provide unbiased advice to the City Council and the County Commissioners on development and zoning matters, to provide a public forum that fosters public participation and transparency in land development and planning, to adopt and maintain a comprehensive plan for the metropolitan area, and to provide other planning, zoning and land division services that promote the harmonious development of the Tulsa Metropolitan Area and enhance and preserve the quality of life for the region's current and future residents.

Final Subdivision Plat

103 Memorial Center - (CD 8) South of the southwest corner of 101st Street South and South Memorial Drive

This plat consists of 1 Lot, 1 Block, on 7.38 acres.

Staff has received release letters for this plat and can recommend APPROVAL of the Final Plat.

103 Memorial Center

PART OF THE SOUTHEAST QUARTER OF THE NORTHEAST QUARTER ISE/A NE/A) OF SECTION TWENTY-SIX [26]
TOWNSHIP EIGHTEEN [19] NORTH, RANGE I-HIETER [13] EAST, OF THE NODAN MERDIAN
A SUBDIVISION IT HE CITY OF TUBER, TUBER COUNTY, STATE OF OKLAHOMA



RESTRICTED WATERLINE EASEMENT

Notes:

- THIS PLAT MEETS THE DICLAHOMA MINIMUM STANDARDS FOR THE PRACTICE OF LAND SURVEYING AS ADOPTED BY THE DICLAHOMA STATE BOARD OF REGISTRATION FOR PROFESSIONAL ENGINEERS AND LAND SURVEYORS.
- 2 ALL PROPERTY CORNERS ARE SET 3/8" IRON REBAR WITH YELLOW CAP STAMPED "TANNER 1435" UNLESS OTHERWISE NOTED
- 3 THE BEARINGS SHOWN HEREON ARE BASED UPON THE OXLAHOMA STATE PLANE COORDINATE SYSTEM, NORTH ZONE (\$501), NORTH AMERICAN DATUM (NAO B3). THE WEST LINE OF SECTION 26 BEING NORTH 1/20/34/ WEST.

OWNER:

Foundation Land Holding Company-Memorial #1, LLC

AN OXIAHOMA UMITED LIABILITY CON CONTACT: THOMAS COOPEN 6585 South Yale Avenue, Suite 1040 Tulsa, Oklahoma 74136 Phone: (918) 481-7911

SURVEYOR:

Tanner Consulting, L.L.C.

DAN E TANNER, P.L.S. NO. 1435 OK CA NO. 2661, EXPIRES 6/30/2017 5323 South Lewis Avenue Tulsa, Oklahoma 74105 Phone: (918)745-9929 Dan@Tannerbaitshop.com

ENGINEER:

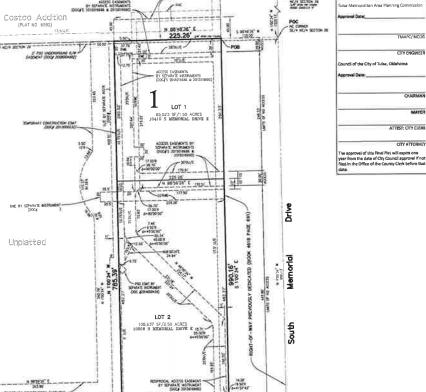
Kimiey-Horn and Associates, inc.

BRADLEY J MOSS, P.E. NO. 23286 OK CA NO. 2740, EXPIRES 6/80/2017 12750 Merit Drive, Suite 1000 Dailas, Texas 75251 Phone: (972)770-1300 brad moss@kimley-horn.com





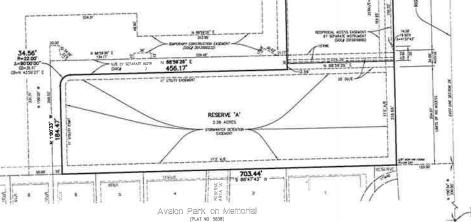
SUBDIVISION AREA: 7.38 ACRES



TMAPC/INCOG CITY ENGINEER

ATTEST: CITY CLERK

103 Memorial Center



DATE OF PREPARATION: NOVEMBER 6, 2015

Final Subdivision Plat

<u>AEP Transmission Services Center</u> - (CD 6) South of the southeast corner of East Archer Street and South 145th East Avenue

This plat consists of 1 Lot, 1 Block, on 70 acres.

Staff has received release letters for this plat and can recommend APPROVAL of the Final Plat.

AEP Transmission OWNER / DEVELOPER ENGINEER / SURVEYOR Service Center Tulsa Engineering & Planning Associates, Inc. AEP Oklahoma Transmission Company, Inc. 9820 East 41st Street, Suite 102 Tulsa, Oklahoma, 74146 P O Box 201 Tulsa, Oklahoma 74102 918 599 2130 918 252 9621 A subdivision in the City of Tulsa, being a part of the S/2 of the NW/4 of lkfile@aep.com JPatMurphy@tulsaengineering.com CERTIFICATE OF AUTHORIZATION NO 3 RENEWAL DATE 1081 30 2017 Section 3, Township 19 North, Range 14 East, of the Indian Meridian, an addition to the City of Tulsa, Tulsa County, State of Oklahoma East Admiral Place Location Map 1 4 ALL-COMMERCE BUSINESS 3 2 188 COMMERCE B Can stamped Fil.S 1257 The northwest corner of U.S. Gove Let S, Socian S, T-19-N, F-14-E Tubus County, State of Oktobrona R-14-E Found 1:2" Steel Fin wCap stangery 1664 Fig. 1.0.13" south and 0.10 each of Steepher UNP. UNP. UNPLATTED Legend PMAG-Neil with UNPLATTED B/L = Building Line U/E = Utility Essement LN.A = Umits of No Access O = Found Monument S 89"53"09"E - 1978.61" 17 x U.S. (Fire Plat No. 5432) == . Lot Address/Square Footage (S.F.) Address shown on this plat were provided by the City of Tulsa House. Sumberry: Department: The address is subset to sharpe and should not b Basis of Bearings The non-settement learning for this survey are based on an accurred belong it is 0000015W strop fire lengt the differ HWH at Section 3, T-15M, FR-14E, if the index Medican Talks Opting, Store of Chilehoma, according to the Obcall U.S. Screenment Survey thread: BAST HITH STREET SOUTH South 145th East Avenue Section 3 Benchmark & Top of a $\frac{3}{4}$ iron pole at the west quarter corner of Section 3, T19-N, R-14-W, Tuite County. The on-site Benchmark was established by GPS observations. to NGS (National Geodetic Survey) stations WHITE, LEONARD, JON, 21RGS AND PIERRE ET using GEOID 12A. Tulsa County 1 Lot - 70.2764 Acres DLEVATION - 725-55 NAVO NIIII Backflow Preventer Valve Found SR* Small Pin The reprincest corner of U.S. Gramman II 1194, II-144 Smaller S. T. 194, II-144 County State of Children responsibility to most a backfor preventer valve near the building. The budge is responsible to comply with all any artificances regarding the regulation of any required backfor preventer valve. New Paul (PLAT NO. 6554) Line Table | District Lot 1, Block 1 70,2764 Acres (Gross) 64,8955 Acres (Nel) S 89"5241"E - 659.42" Unit Laury Forement 335 S. 145th E. Ave. NAMES OF PARTIES -17.5 Littley Easement 17.# Littley Essement 29" Building Line The south time of the Atlant of Section 3, T-19-A, N-14-E, Tube County, State of Chinho west UNPLATTED UNPLATTED Found a Breaz Cap. The auditorial control of Section 2 7-19-1, R-14 AEP Transmission Service Center -East 11th Street South - ---Date of Preparation: October 29, 2015 Sheet 1 of 2 C US OCCUPANT A COST FOR Plat thes: 11/04/2015 - 12:46 PM





Case Number: PUD-542-8 **Minor Amendment**

Hearing Date: November 18, 2015

Case Report Prepared by:

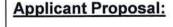
Jay Hoyt

Owner and Applicant Information:

Applicant: John Sanford

Property Owner: Robert Patel

Location Map: (shown with City Council Districts)



Concept summary: PUD minor amendment to reduce front yard setback from 35 ft to 30

ft.

Gross Land Area: .52 acres

Location: West of the NW/c of East 86th Street South & South Sheridan Road

6312 East 85th Court

Lot 15, Block 1 Sheridan Oaks

Zoning:

Existing Zoning: RS-1/PUD-542 Proposed Zoning: No Change

Staff Recommendation:

Staff recommends APPROVAL.

Comprehensive Plan:

Land Use Map: Existing Neighborhood Growth and Stability Map: Stability

Staff Data:

TRS: 8315

CZM: 53

Atlas: 1005

City Council District: 8

Councilor Name: Phil Lakin

County Commission District: 3

Commissioner Name: Ron Peters

SECTION I:

PUD-542-8 Minor Amendment

STAFF RECOMMENDATION

Amendment Request: Modify the PUD to reduce the front yard setback from 35 ft to 30 ft.

<u>Staff Comment:</u> This request can be considered a Minor Amendment as outlined by Section 1107.H.9 PUD Section of the City of Tulsa Zoning Code.

"Changes in structure heights, building setbacks, yards, open spaces, building coverage and lot widths or frontages, provided the approved Development Plan, the approved PUD standards and the character of the development are not substantially altered."

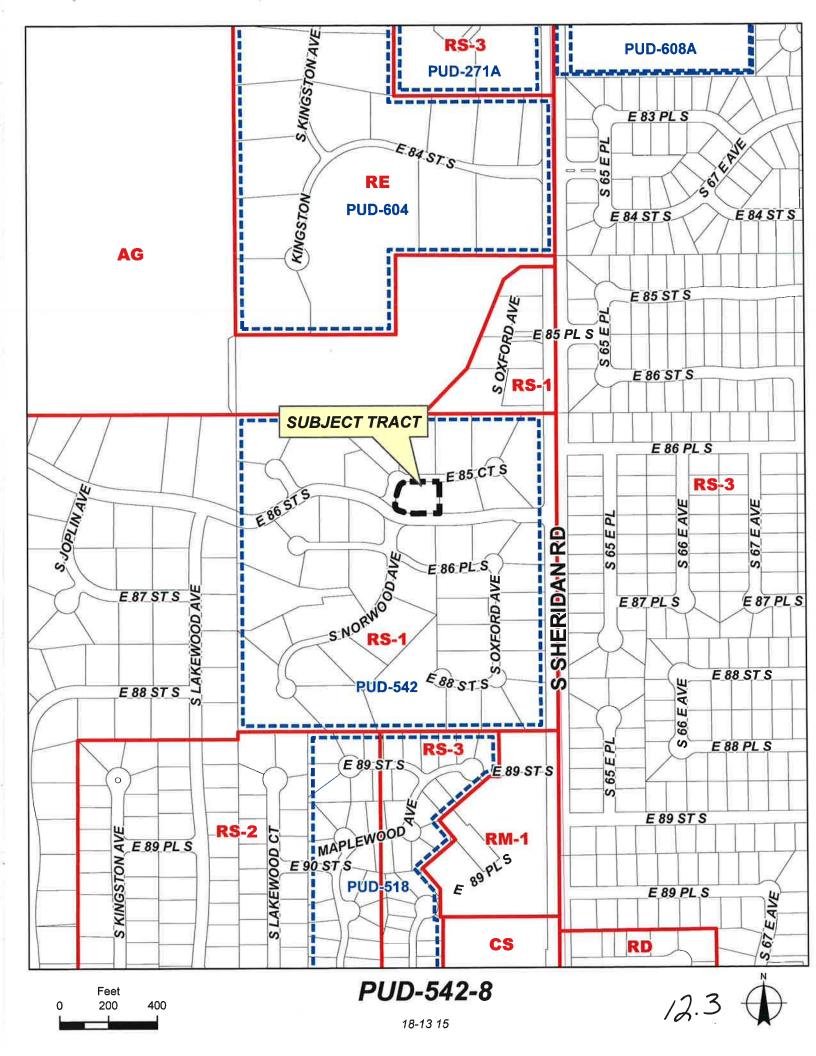
Staff has reviewed the request and determined:

- 1) The requested amendment does not represent a significant departure from the approved development standards in the PUD.
- 2) All remaining development standards defined in PUD-542 and subsequent minor amendments shall remain in effect.

Exhibits included with staff recommendation:

INCOG zoning case map INCOG aerial photo Applicant Site Plan

With considerations listed above, staff recommends **approval** of the minor amendment request to reduce the front yard setback from 35 ft to 30 ft.





Feet 0 200 400

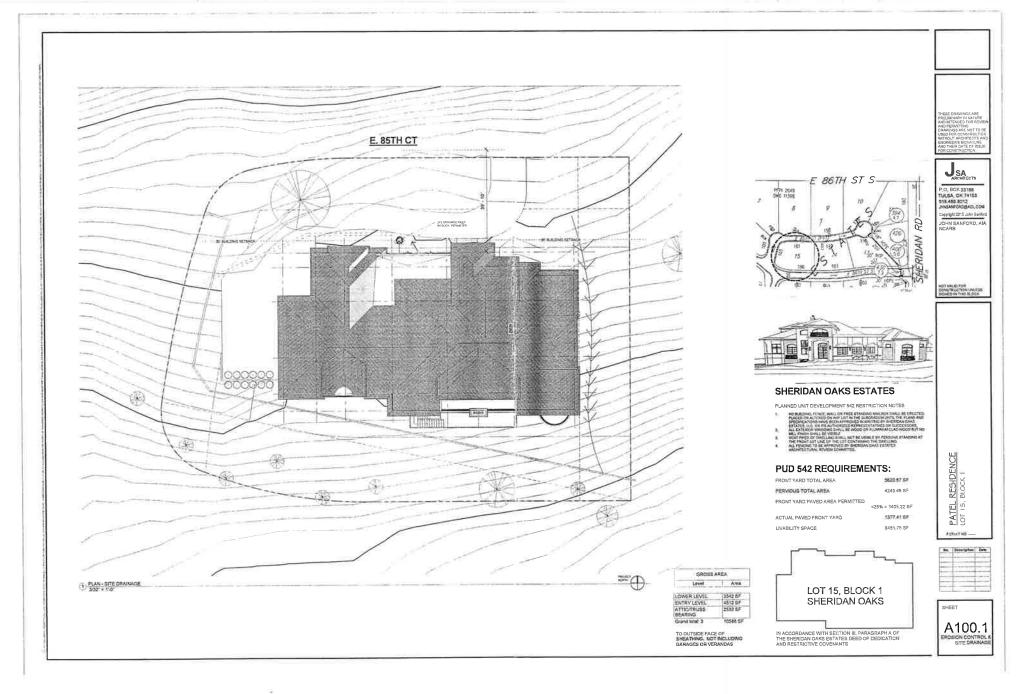


PUD-542-8

Note: Graphic overlays may not precisely align with physical features on the ground.

Aerial Photo Date: March 2014





	e		



Case Number: PUD-820-2
Minor Amendment

Hearing Date: November 18, 2015

Case Report Prepared by:

Jay Hoyt

Owner and Applicant Information:

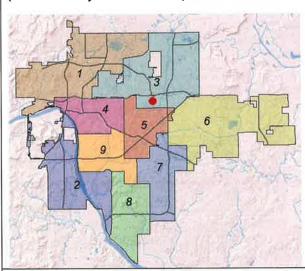
Applicant: Lou Reynolds

Property Owner: Couch Holdings, LLC c/o

Eller & Detrich, P.C.

Location Map:

(shown with City Council Districts)



Applicant Proposal:

Concept summary: PUD minor amendment to modify the building height requirements.

Gross Land Area: 26 acres

Location: South and East of the SE/c of South Memorial Drive and East Admiral

Place

<u>Zoning:</u>

Existing Zoning: CH/PUD-820

Proposed Zoning: No Change

Comprehensive Plan:

Land Use Map: Employment

Growth and Stability Map: Growth

Staff Recommendation:

Staff recommends APPROVAL.

Staff Data:

TRS: 9-30-1

CZM: 38

Atlas: 451

City Council District: 3

Councilor Name: David Patrick

County Commission District: 2

Commissioner Name: Karen Keith

SECTION I:

PUD-820-2 Minor Amendment

STAFF RECOMMENDATION

<u>Amendment Request:</u> To modify the Development Standards for maximum building height.

The applicant proposes to modify the height standards as outlined in Exhibit B and has included a provision that the height standards listed for the building side walls not apply to the loading dock area and with respect to the south and north walls of the building, that portion of the building between the roof plate of the south and north building wall and the peak of the roof.

<u>Staff Comment:</u> This request can be considered a Minor Amendment as outlined by Section 1107.H.9 PUD Section of the City of Tulsa Zoning Code.

"Changes in structure heights, building setbacks, yards, open spaces, building coverage and lot widths or frontages, provided the approved Development Plan, the approved PUD standards and the character of the development are not substantially altered."

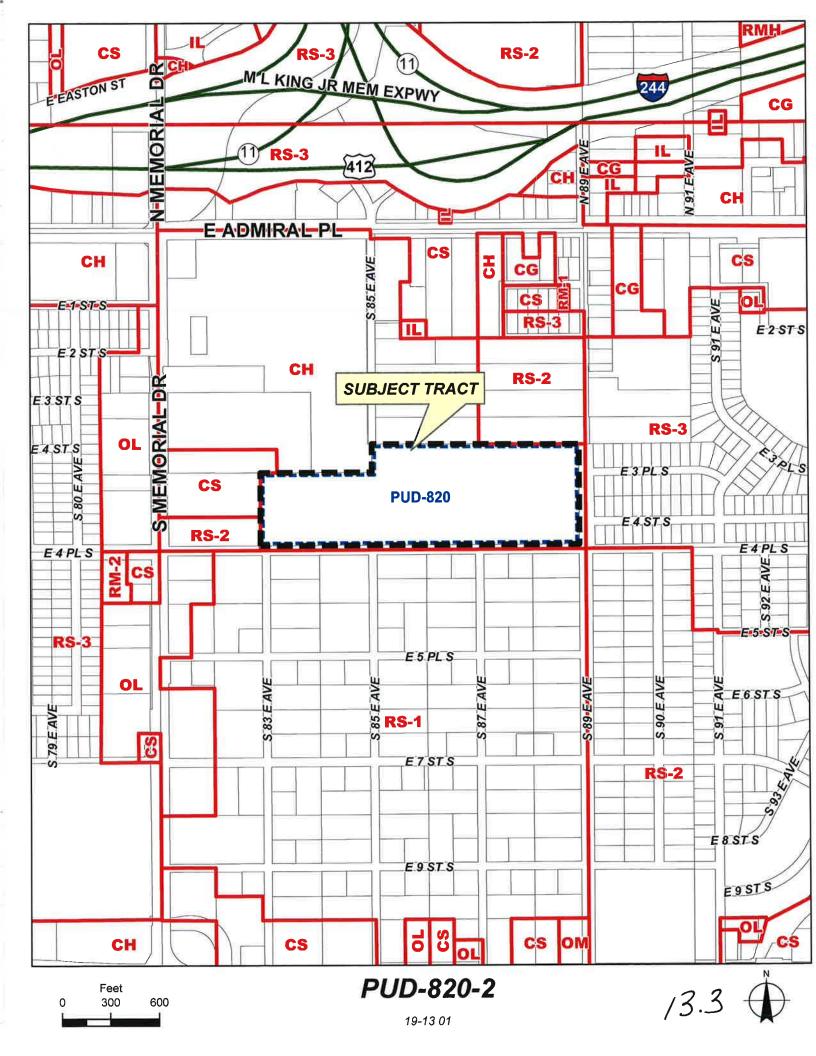
Staff has reviewed the request and determined:

- 1) The requested amendment does not represent a significant departure from the approved development standards in the PUD.
- 2) All remaining development standards defined in PUD-820 and subsequent minor amendments shall remain in effect.

Exhibits included with staff recommendation:

INCOG zoning case map
INCOG aerial photo
Applicant Exhibit A – Legal Description
Applicant Exhibit B – Amendment Text
Applicant Exterior Elevations

With considerations listed above, staff recommends **approval** of the minor amendment request to modify the Development Standards for maximum building height.





Feet 0 300 600



PUD-820-2

Note: Graphic overlays may not precisely align with physical features on the ground.

Aerial Photo Date: March 2014 / 3.



EXHIBIT "A"

LEGAL DESCRIPTION

PUD 820-2

A TRACT OF LAND IN THE NORTHWEST QUARTER (NW/4) OF SECTION ONE (1), TOWNSHIP NINETEEN (19) NORTH, RANGE THIRTEEN (13) EAST OF THE INDIAN BASE AND MERIDIAN, TULSA COUNTY, STATE OF OKLAHOMA, ACCORDING TO THE UNITED STATES GOVERNMENT SURVEY THEREOF, BEING MORE PARTICULARLY DESCRIBED AS FOLLOWS, TO-WIT: BEGINNING AT A POINT 627.40 FEET EAST AND 30 FEET NORTH OF THE SOUTHWEST CORNER OF THE NW/4 OF SAID SECTION 1; THENCE NORTH 0°19'19" WEST A DISTANCE OF 456.00 FEET; THENCE NORTH 89°38'42" EAST A DISTANCE OF 699.21 FEET; THENCE NORTH 0°14'29" WEST A DISTANCE OF 173.03 FEET; THENCE NORTH 89°42'18" EAST A DISTANCE OF 1295 FEET TO THE WEST BOUNDARY OF 89TH EAST AVENUE; THENCE SOUTH 0°19'41" WEST A DISTANCE OF 630.49 FEET ALONG THE WEST BOUNDARY OF 89TH EAST AVENUE; THENCE SOUTH 89°46'37" WEST A DISTANCE OF 1987.06 FEET ALONG THE NORTH BOUNDARY OF EAST 4TH PLACE TO THE POINT OF BEGINNING.

EXHIBIT "B"

PUD MINOR AMENDMENT

PUD 820-2

PUD 820-2 is submitted to request a revision to the Development Standards for Building Height. The requested modification is as follows:

MAXIMUM BUILDING HEIGHT:

2-Stories/43 FT

With building side walls as follows:

East:

39 FT in height as measured from finished grade.

West:

39 FT in height as measured from finished grade.

North:

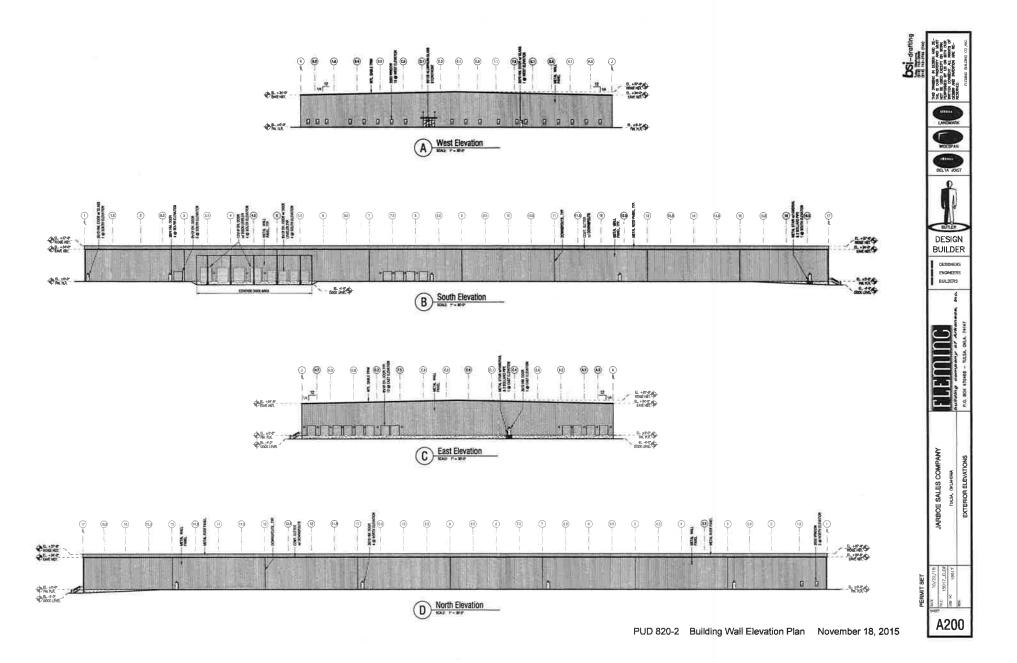
37 FT in height as measured from finished grade.

South:

37 FT in height as measured from finished grade.

The above limits on the height of a building side wall shall not include: (1) any portion of the building within a loading dock area; or (2) with respect to the south and north walls of the building that portion of the building between the roof plate of the south or north building wall and the peak of the roof.

Except as modified above, the remainder of PUD 820-1 Development Standards will remain the same.



*	3:		



Case Number: PUD-168-A **Detail Site Plan**

Hearing Date: November 18, 2015

Case Report Prepared by:

Jay Hoyt

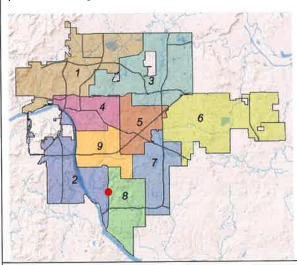
Owner and Applicant Information:

Applicant: Lou Reynolds

Property Owner: Walnut Creek Partners, LLC

Location Map:

(shown with City Council Districts)



Applicant Proposal:

Detailed Site Plan:

Plan represents details for a new car care center within the PUD.

Gross Land Area: 8.99 Acres

Location: South of the Southeast corner of South Harvard Avenue and East 81st Street South

Part of Lot 1 Block 1 Forest Creek Shopping

Center

Zoning:

Existing Zoning: RS-2/OL/CS/PUD-168-A

Proposed Zoning: No Change

Staff Recommendation:

Staff recommends APPROVAL.

Comprehensive Plan:

Land Use Map: Neighborhood Center Growth and Stability Map: Growth

Staff Data:

TRS: 8316

CZM: 52

Atlas: 1421

City Council District: 8

Councilor Name: Phil Lakin

County Commission District: 3

Commissioner Name: Ron Peters

SECTION I: PUD-168-A Detailed Site Plan

STAFF RECOMMENDATION

CONCEPT STATEMENT:

The applicant is requesting detail site plan approval on a 8.99 Acre site in a Planned Unit Development for a new car care center to be located in an existing one story building.

PERMITTED USES:

Uses as permitted as a matter of right within the CS district with the exception of those uses permitted in Use Units 16, 18 and 20. Use Unit 17 with repair work limited to cars and light trucks. The car care center proposed for this project is allowed by right.

DIMENSIONAL REQUIREMENTS:

The submitted site plan meets all applicable building height, floor area, density, open space, and setback limitations. No modifications of the previously approved Planned Unit Development are required for approval of this site plan.

ARCHITECTURAL GUIDELINES:

The new building meets all applicable architectural guidelines in the Planned Unit Development.

OFF-STREET PARKING AND VEHICULAR CIRCULATION:

The site plan meets the minimum parking defined in the Tulsa Zoning Code and the Planned Unit Development.

LIGHTING:

Site lighting plans not provided. Wall mounted lighting is prohibited on the south side of the area where Use Unit 17 is allowed. Any ground lighting will be pointed down and away from the residential area south of East 83rd Street South and is limited to 16 ft in height.

SIGNAGE:

The site plan does not illustrate signage. Any new signage will require a separate permit. All signage will be required to meet the Planned Unit Development Standards. Any ground or monument signs placed in an easement will require a license agreement with the City prior to receiving a sign permit. This staff report does not remove the requirement for a separate sign plan review process. Wall mounted business signs are not permitted on the south face of the building.

SITE SCREENING AND LANDSCAPING:

The open space, landscape area and screening are consistent with the Planned Unit Development requirements and meet the minimum standards of the Landscape portion of the Tulsa Zoning Code. This staff report does not remove the requirement for a separate landscape plan review process.

PEDESTRIAN ACCESS AND CIRCULATION:

Sidewalks are shown along South Harvard Avenue and a portion of East 83rd Street South. The plan displays pedestrian paths adjacent to the proposed building.

MISCELLANEOUS SITE CONSIDERATIONS:

There are no concerns regarding the development of this area.

SUMMARY:

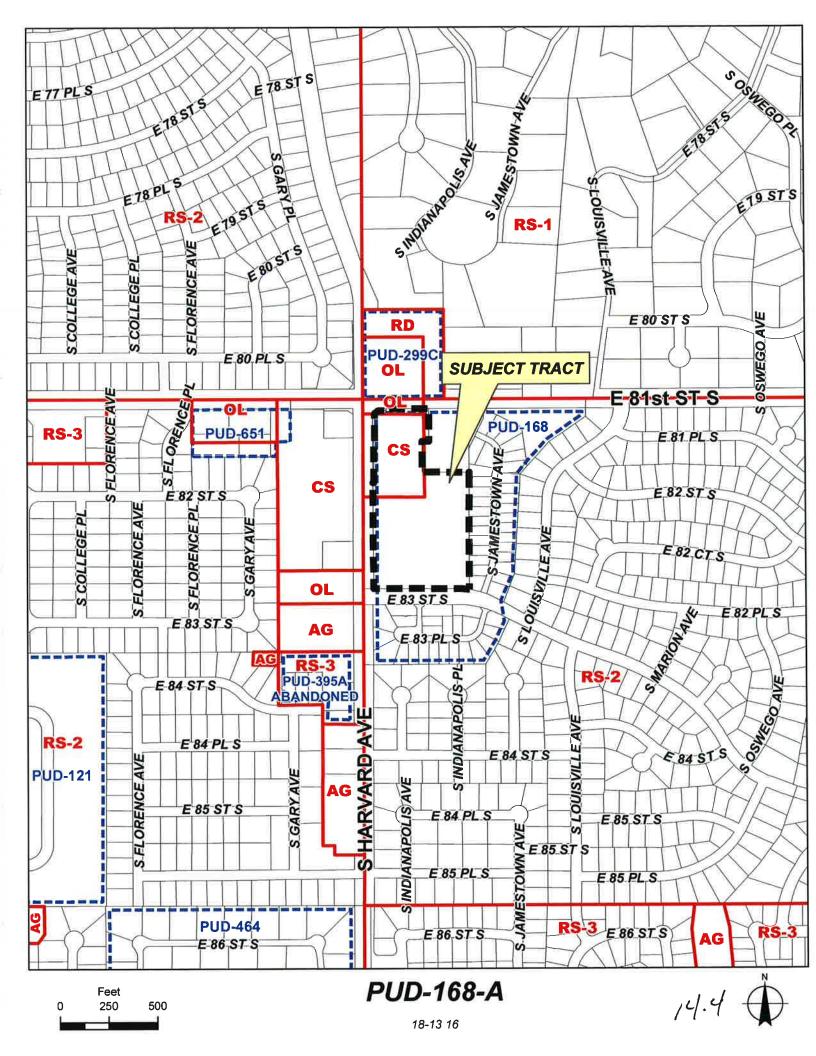
Staff has reviewed the applicant's submittal of the site plan as it relates to the approved **PUD-168-A**. The site plan submittal meets or exceeds the minimum requirements of the Planned Unit Development. Staff finds that the uses and intensities proposed with this site plan are consistent with the approved Planned Unit Development, and the stated purposes of the Planned Unit Development section of the Zoning Code.

Exhibits included with staff recommendation:

INCOG zoning case map INCOG aerial photo Applicant Site Plan

Staff recommends APPROVAL of the detail site plan for the proposed new car care facility.

(Note: Detail site plan approval does not constitute sign plan or landscape plan approval.)





Feet 0 250 500



PUD-168-A

18-13 16

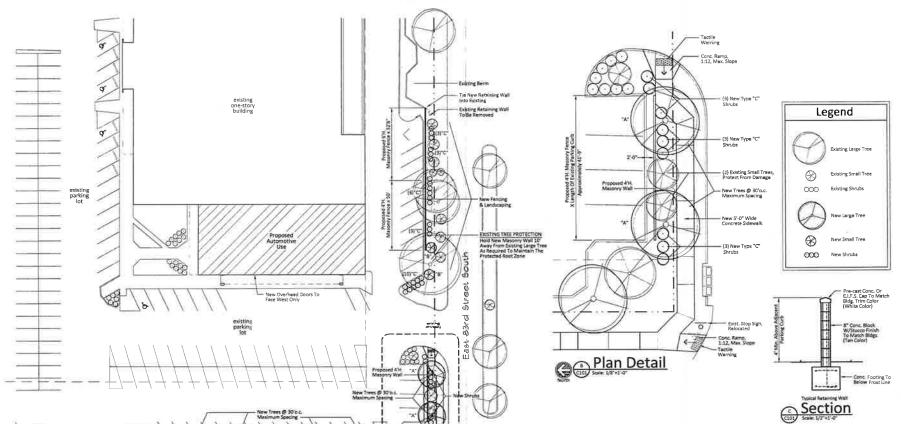
Note: Graphic overlays may not precisely align with physical features on the ground.

Aerial Photo Date: March 2014 / 4. 5



Proposed Site Plan Revision

To PUD-168



Freimnary site Flan For:

Wallmult Creek Shoppping Center
East 81st Street South & South Harvard Avenue
okuahama

General Notes

he Contractor Shell Verify Basct Grades in The Plaid. Verify Basc temp Langths To Comply 18th Resp Requirements.

reary Langua to Longua and reary resourcements.

2. All littles of Courses François for the Resistances and 1960 pel (*)

3. In Communication Courses of C

A True Commerciae Brail Provide New Statements To Heat City Of Tules Brandwise

The Contractor Shall Mostly The Existing Springer System As Regist
 For The Installation Of The New Landscaping.

Rev Tell Statistics Cot on the England Cot of the Area of N All Cot of the Co

		F	lant Schedule	
NEU	LARGE TREES			
TARK.	COPPONINATE	gty.	BOTANCAL NAME	8422
A	LACEBARK BLM		ILMS PARAPOLIA	2 VT CALABIL HIN
NEL	SMALL TREES			
HARRIS	COMONNUME	GTY.	BOTANCAL NAME	5/25
101	JAPANESE HAPLE	7	ACER DANIATES	rc4.
NEL	SHRUBS			
HARK	COPPON NAME	QTY.	BOTANCE NAME	5/22
100	COTTACT BURNING BUSH	34	EXONITED ACATUS CONTRACTA	1 64





South Harvard Avenue

Site/Landscaping Plan



AC-137 Case #:

Alternative Compliance Landscape Plan

Hearing Date: November 18, 2015

Case Report Prepared by:

Jay Hoyt

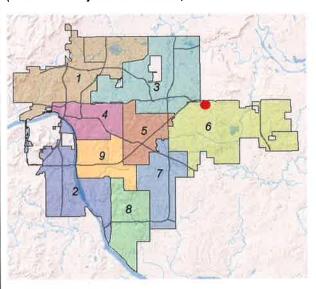
Owner and Applicant Information:

Applicant: MS Consultants, Inc.

Property Owner: American Electric Power

Location Map:

(shown with City Council Districts)



Applicant Proposal:

Concept summary:

Request for Alternative Compliance Landscape Plan to irrigate trees in the street yard by means of slow release water bags in lieu of a permanent underground irrigation system.

Net Land Area:

70.3 Acres

Location:

South of the SE/c East Admiral Place and South 145th East Avenue

Zoning:

Proposed Zoning: No Change

Existing Zoning:

Comprehensive Plan:

Land Use Map: Employment

Growth and Stability Map: Area of Growth

Staff Recommendation:

Staff recommends approval.

The request provides satisfactory alternative plans for the landscape standards of Chapter 10 of the Tulsa Zoning Code

Staff Data:

TRS:

19-14-3

CZM:

40

Atlas: 370

City Council District:

Councilor Name: Connie Dodson

County Commission District: 1

Commissioner Name: John Smaligo

AC-137 ALTERNATIVE COMPLIANCE LANDSCAPE PLAN

SECTION I:

The applicant is requesting TMAPC approval for an Alternative Compliance Landscape Plan for a property located South of the Southeast Corner of East Admiral Place and South 145th East Avenue.

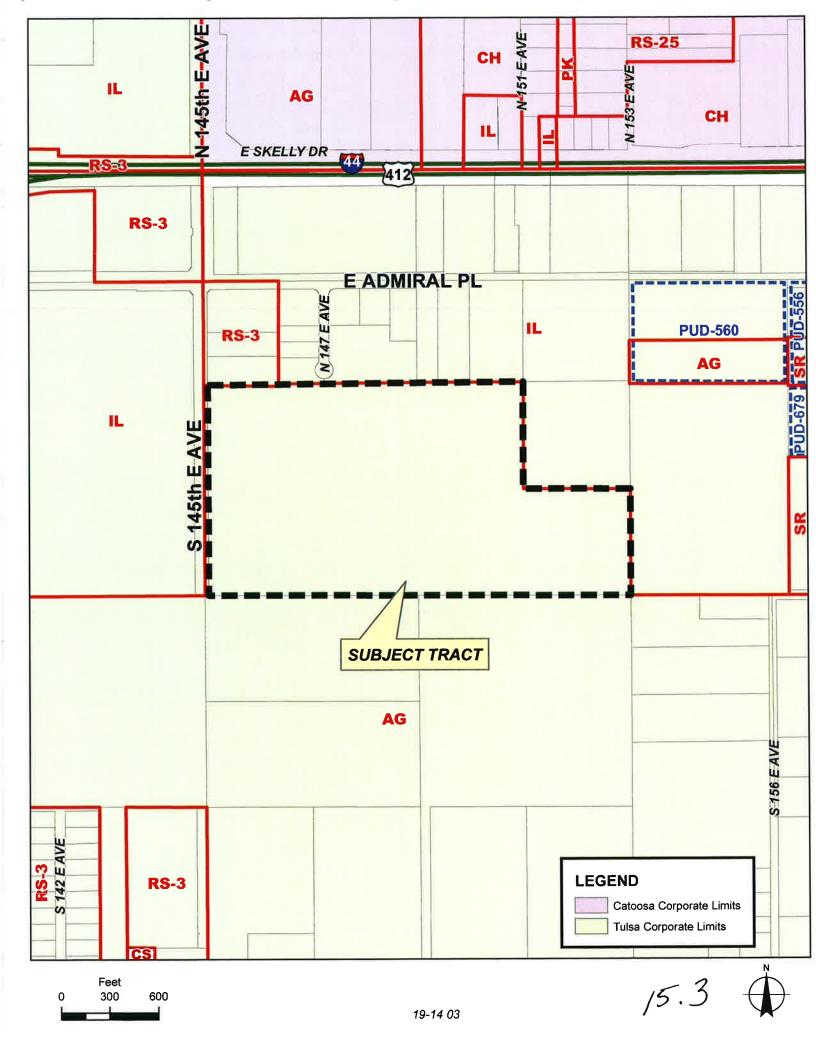
The landscape plan submitted does not meet the technical requirements of the Chapter 10 of the code for the following reasons:

1) An underground irrigation system is not provided as required per section 1002.D.2.

The applicant has stated the number of trees provided in the street yard will exceed the amount required by the Zoning Code and that. Also, other than the street yard irrigation and landscaping around the gated and fenced parking areas, all site landscaping will meet the requirements of the Zoning Code.

Staff contends the applicant has met the requirement that the submitted Alternative Compliance Landscape Plan "be equivalent or better than" the technical requirements of Chapter 10 of the code and recommends **APPROVAL** of Alternative Compliance Landscape Plan AC-137.

SECTION II: Applicants landscape plan is included as an attachment.





Note: Graphic overlays may not precisely align with physical features on the ground.

LEGAL DESCRIPTION PER TITLE COMMITMENT:

The Southwest Quarter of the Northwest Quarter (SW/4 NW/4) and the West Half of the Southeast Quarter of the Northwest Quarter (W/2 SE/4 NW/4) and the Southeast Quarter of the Southeast Quarter (SE/4 SE/4 NW/4) of Section Three (3), Township Nineteen (19) North, Range Fourteen (14) East of the Indian Base and Meridian, Tulsa County, State of Oklahoma, according to the U. S. Government Survey thereof.

LEGAL DESCRIPTION PREPARED BY THE SURVEYOR:

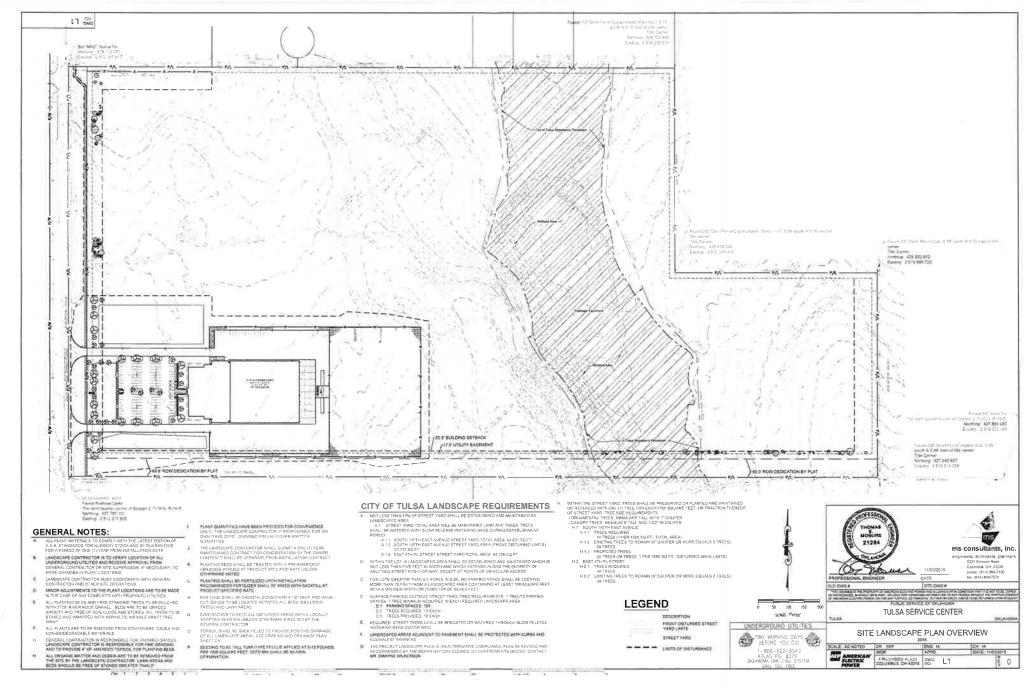
The property described as follows is the same as the property described in the Title Commitment:

A tract of land located in the S/2 of the NW/4 of Section 3, T-19-N, R-14-E of the Indian Meridian, Tulsa County, State of Oklahoma, according to the Official U.S. Government Survey thereof, being more particularly described as follows:

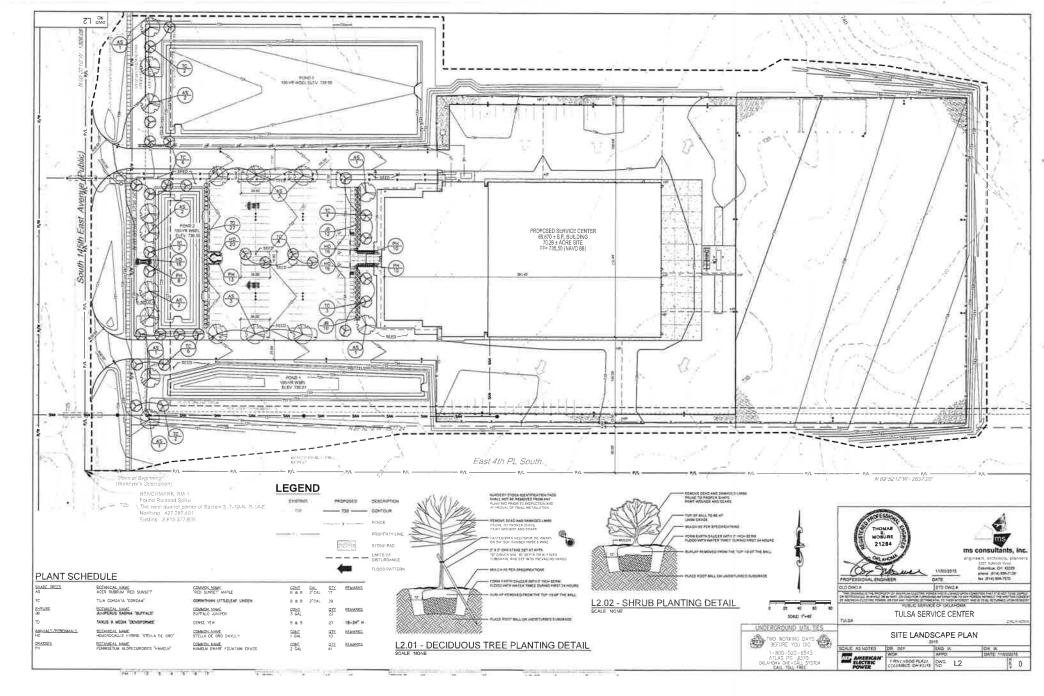
Beginning at the west quarter corner of Section 3, T-19-N, R-14-E of the Indian Meridian; Thence N 00°00'10" W along the west line of the NW/4 of Section 3, a distance of 1326.08 feet to the northwest corner of S/2 of the NW/4 of Section 3; Thence S 89°53'09" E along the north line of the S/2 of the NW/4 of Section 3, a distance of 1978.61 feet to the northeast corner of the NW/4 of the SE/4 of the NW/4 of Section 3; Thence S 00°01'41" W along the east line of the NW/4 of the SE/4 of the NW/4 of Section 3, a distance of 663.31 feet to the southeast corner of the NW/4 of the SE/4 of the NW/4 of Section 3; Thence S 89°52'41" E along the north line of the SE/4 of the SE/4 of the NW/4 of Section 3, a distance of 659.42 feet to the northeast corner of the SE/4 of the SE/4 of the NW/4 of Section 3; Thence S 00°02'17" W along the east line of the SE/4 of the SE/4 of the NW/4 of Section 3, a distance of 663.40 feet to the southeast corner of the SE/4 of the SE/4 of the NW/4 of Section 3 also being the center quarter corner of Section 3; Thence N 89°52'12" W along the south line of the NW/4 of Section 3, a distance of 2637.20 feet to the "Point of Beginning".

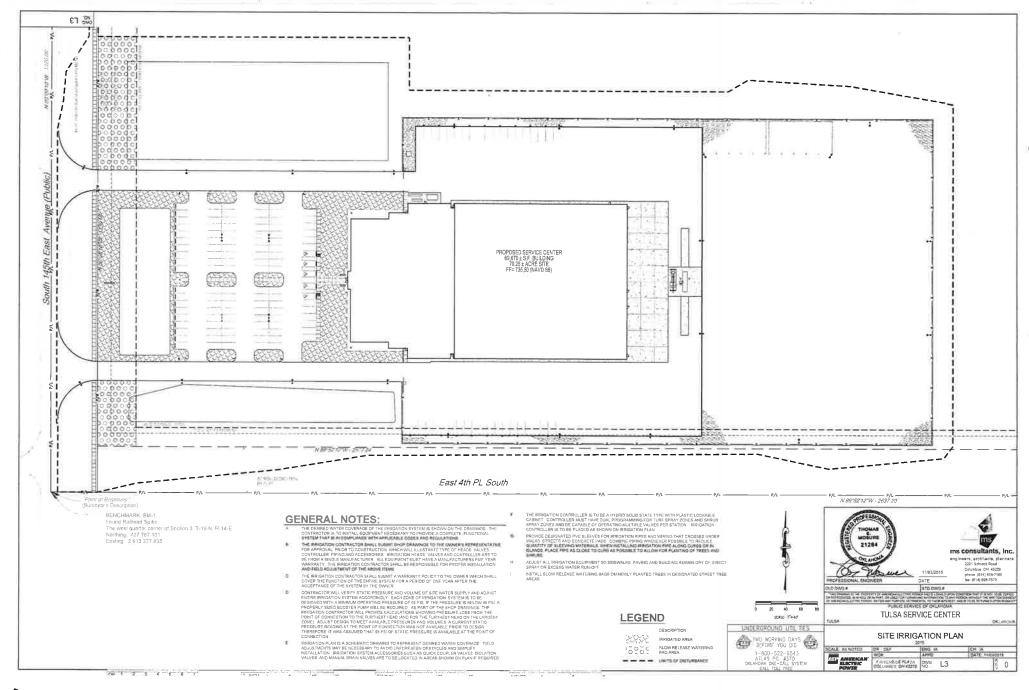
Said tract contains 3,061,239 square feet or 70.2764 acres.

The non-astronomic bearings for said tract are based on an assumed bearing of N 00°00'10" W along the east line of the NW/4 of Section 3, T-19-N, R-14-E of the Indian Meridian, Tulsa County, State of Oklahoma, according to the Official U.S. Government Survey thereof.



15.6









Case Number: PUD-742-A

Detail Site Plan

Hearing Date: November 18, 2015

Case Report Prepared by:

Jay Hoyt

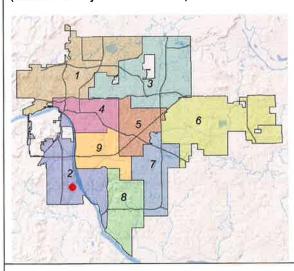
Owner and Applicant Information:

Applicant: Lou Reynolds

Property Owner: Jenks Public Schools

Location Map:

(shown with City Council Districts)



Applicant Proposal:

Detailed Site Plan:

Plan represents details for a new school within the PUD.

Gross Land Area: 24.86 Acres

Location: South of the Southeast corner of South Elwood Avenue and West 71st Street South

Zoning:

Existing Zoning: OL/PUD-742-A

Proposed Zoning: No Change

Comprehensive Plan:

Land Use Map: Employment

Growth and Stability Map: Growth

Staff Recommendation:

Staff recommends APPROVAL.

Note: Several offsite items were added as site by the City Council Level including: Bridge over ditch, crosswalk with signal, sidewalks on west side of Elwood, and street lights on Elwood that will be permitted through the IDP or capital improvement process. Those items are not included as part of this review process.

Staff Data:

TRS: 8212

CZM: 51

Atlas: 1280

City Council District: 2

Councilor Name: Jeannie Cue

County Commission District: 2

Commissioner Name: Karen Keith

SECTION I: PUD-742-A Detailed Site Plan

STAFF RECOMMENDATION

CONCEPT STATEMENT:

The applicant is requesting detail site plan approval on a 24.86 Acre site in a Planned Unit Development for a school, including one, three story building.

PERMITTED USES:

Uses permitted as a matter of right in Use Unit 1, Area-Wide Uses by Right; Use Unit 5, Community Services & Similar Uses, limited to schools offering a compulsory education curriculum; Use Unit 21, Business Signs and Outdoor Advertising Signs, limited to Ground Signs identifying the Project, Wall Signs and Directional Signs; and Uses customarily accessory to the Permitted Uses. The school proposed for this project is allowed by right.

DIMENSIONAL REQUIREMENTS:

The submitted site plan meets all applicable building height, floor area, density, open space, and setback limitations. No modifications of the previously approved Planned Unit Development are required for approval of this site plan.

ARCHITECTURAL GUIDELINES:

The new building meets all applicable architectural guidelines in the Planned Unit Development.

OFF-STREET PARKING AND VEHICULAR CIRCULATION:

The site plan meets the minimum parking defined in the Tulsa Zoning Code and the Planned Unit Development.

LIGHTING:

Site lighting plans provided. Within fifty feet (50 FT) of the boundary of the PUD, no light standard or building-mounted light shall exceed sixteen feet (16 FT) in height. Greater than fifty feet (50 FT) from the PUD boundary, no light standard or building-mounted light shall exceed thirty feet (30 FT) in height. All light standards shall be hooded and directed downward and away from the boundary of the PUD. Shielding of outdoor lighting shall be designed so as to prevent the light producing element or reflector of the light fixture from being visible to persons standing at ground level along the boundary of adjacent properties.

SIGNAGE:

The site plan does not illustrate signage. Any new signage will require a separate permit. All signage will be required to meet the Planned Unit Development Standards. Any ground or monument signs placed in an easement will require a license agreement with the City prior to receiving a sign permit. This staff report does not remove the requirement for a separate sign plan review process. Wall mounted business signs are not permitted on the south face of the building.

SITE SCREENING AND LANDSCAPING:

The open space, landscape area and screening are consistent with the Planned Unit Development requirements and meet the minimum standards of the Landscape portion of the Tulsa Zoning Code. This staff report does not remove the requirement for a separate landscape plan review process.

PEDESTRIAN ACCESS AND CIRCULATION:

Sidewalks are shown along South Elwood Avenue. The plan displays pedestrian paths adjacent to the proposed building and parking areas.

MISCELLANEOUS SITE CONSIDERATIONS:

There are no concerns regarding the development of this area.

SUMMARY:

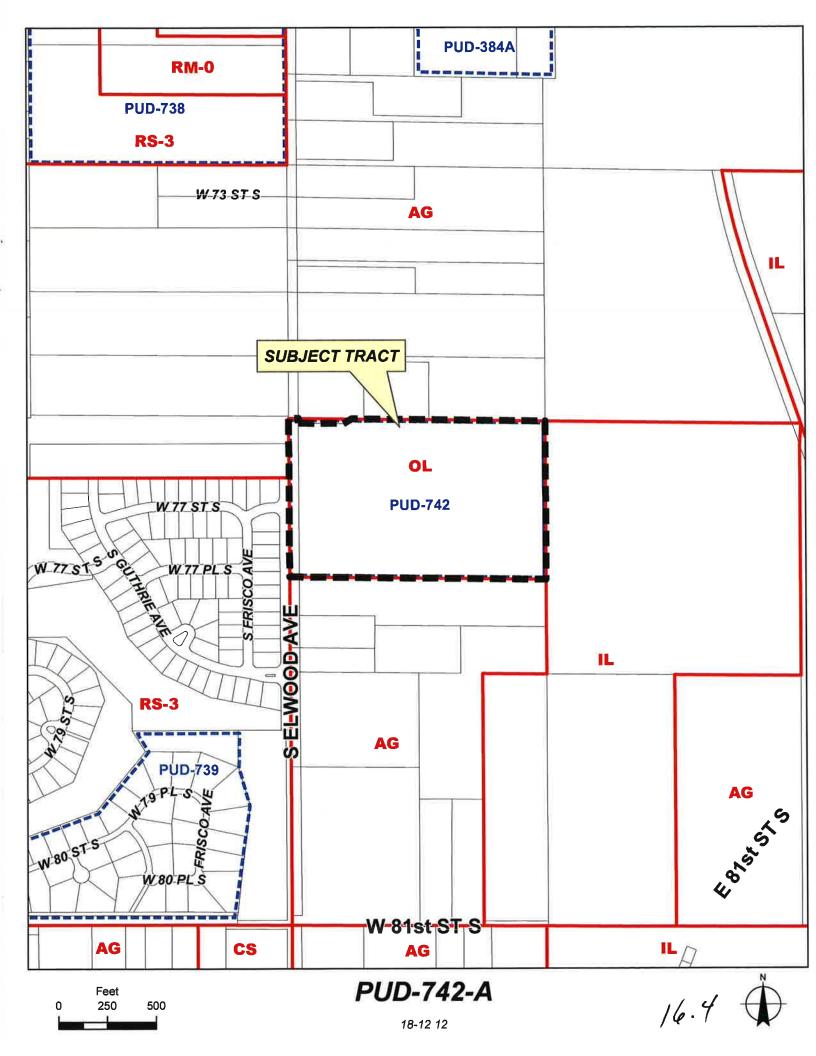
Staff has reviewed the applicant's submittal of the site plan as it relates to the approved **PUD-742-A**. The site plan submittal meets or exceeds the minimum requirements of the Planned Unit Development. Staff finds that the uses and intensities proposed with this site plan are consistent with the approved Planned Unit Development, and the stated purposes of the Planned Unit Development section of the Zoning Code.

Exhibits included with staff recommendation:

INCOG zoning case map INCOG aerial photo Applicant Site Plan Applicant Exterior Elevations Applicant Site Lighting Plans

Staff recommends APPROVAL of the detail site plan for the proposed new school.

(Note: Detail site plan approval does not constitute sign plan or landscape plan approval.)





Feet 0 250 500

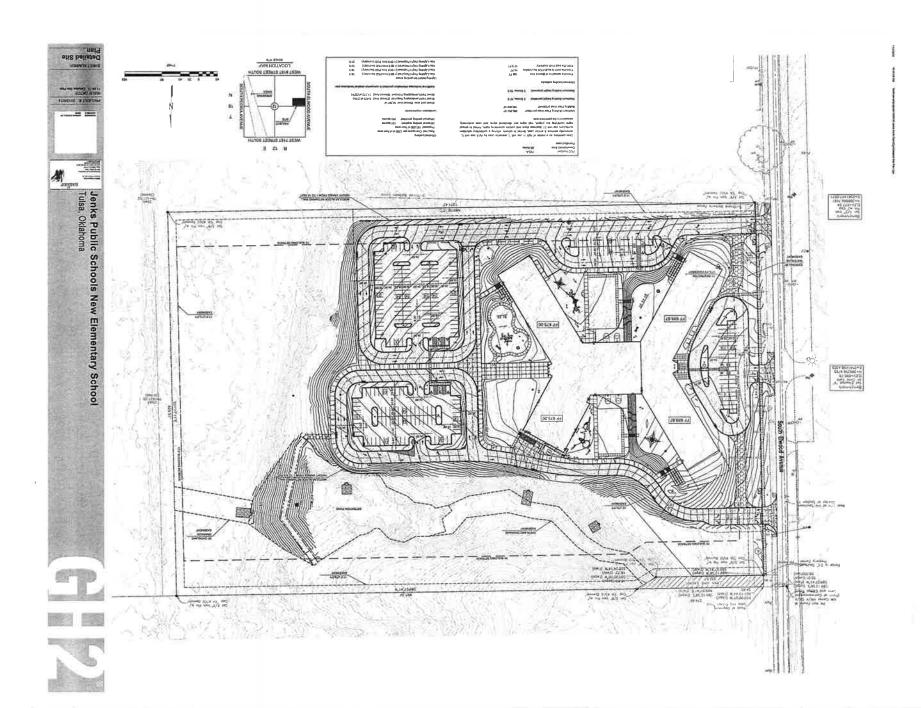


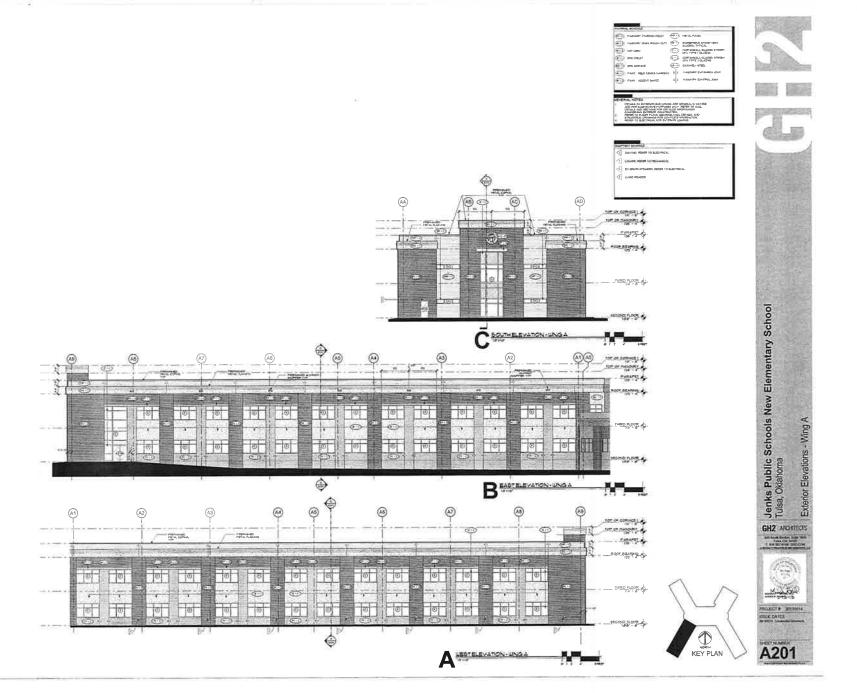
PUD-742-A

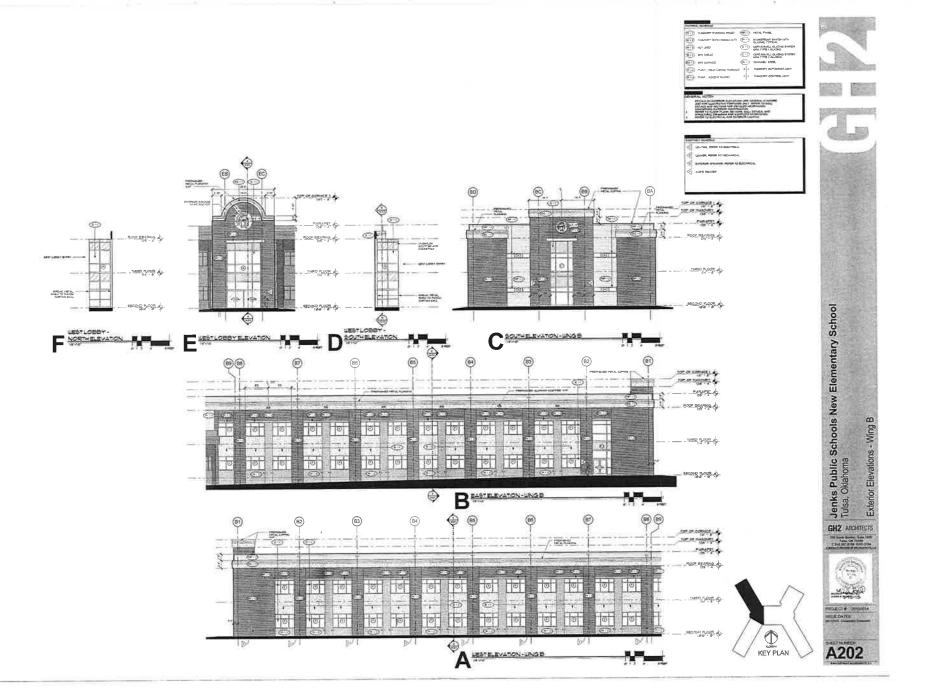
Note: Graphic overlays may not precisely align with physical features on the ground.

Aerial Photo Date: March 2014 / 6.5



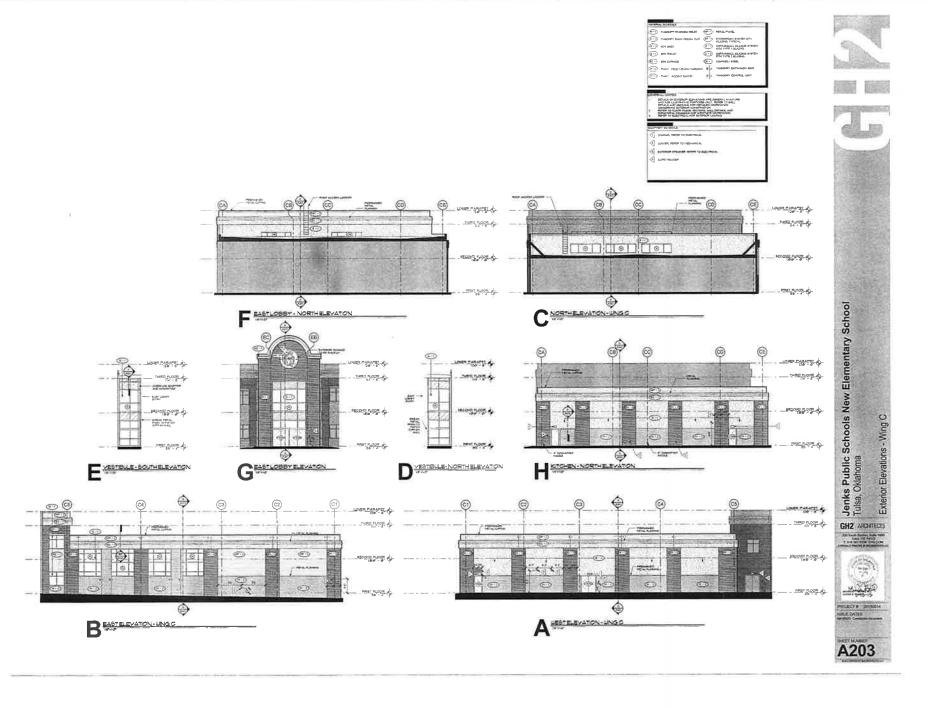


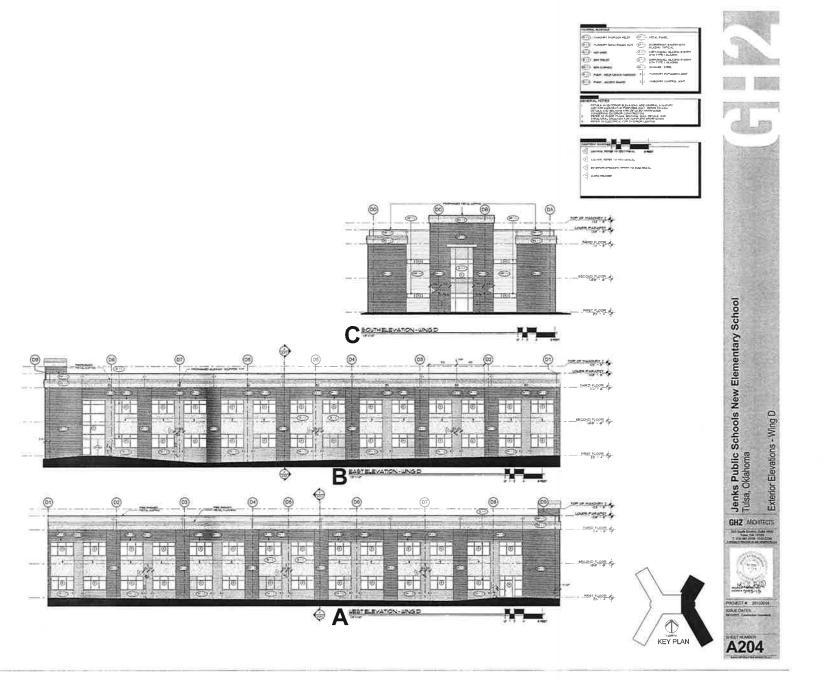


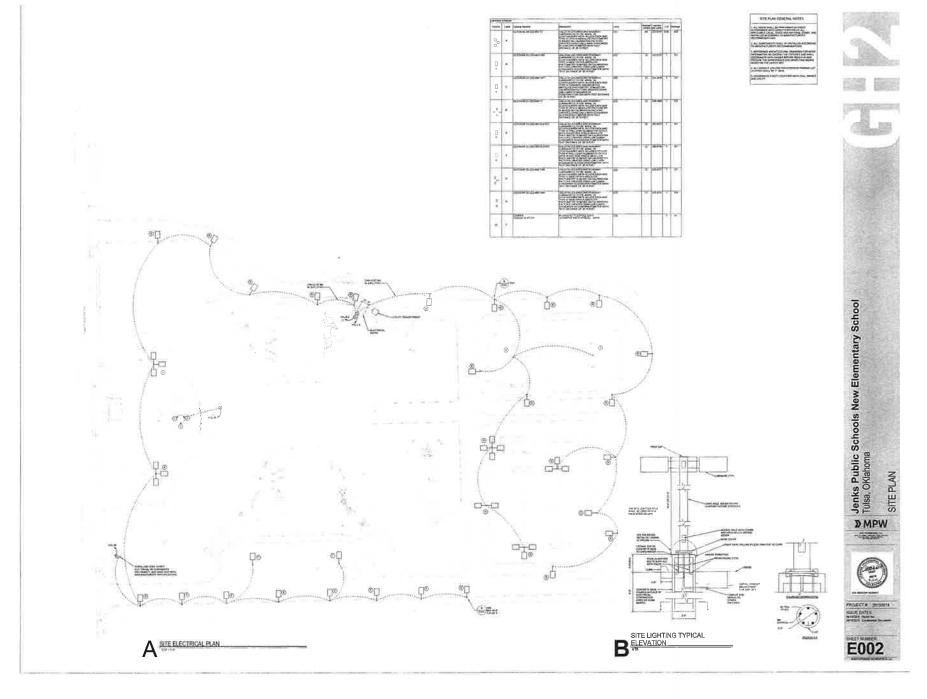


6.8









16.13



Case Number: CPA-38

Comprehensive Plan Amendment (related to Z-7320 – scheduled for 1/6/2016 TMAPC public hearing)

Hearing Date: November 18, 2015

Case Report Prepared by:

Nikita Moye, AICP

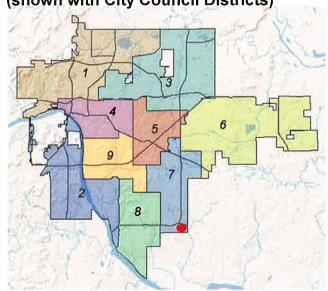
Owner and Applicant Information:

Applicant: Andrew A. Shank

Property Owner: Grace Fellowship Title Holding Corp.

Location Map:

(shown with City Council Districts)



Applicant Proposal:

Land Use Map change from *New Neighborhood* to *Regional Center*

Existing Use: Vacant

Proposed Use: Office/Medical

Tract Size: 26.7 acres

Location: Southwest corner of E. 96th Street

South and South Garnett Road

Comprehensive Plan:

Land Use Map:

Existing: *New Neighborhood* Proposed: *Regional Center*

Stability and Growth Map: Area of Growth

Existing: Area of Growth

Staff Recommendation:

Staff recommends **approval** of the *Regional Center* designation.

City Council District: 7

Councilor Name: Anna America

County Commission District: 3

Commissioner Name: Ron Peters

Zoning:

Existing Zoning: AG

Proposed Zoning: CO (pending case Z-7320)

TMAPC Staff Report CPA-38 November 18, 2015

COMPREHENSIVE PLAN LAND USE MAP AMENDMENT REQUEST

Southwest corner of E. 96th Street South and South Garnett Road

I. PROPERTY INFORMATION AND LAND USE REQUEST

Existing Land Use: New Neighborhood

Existing Stability and Growth designation: Area of Growth

Proposed Land Use: Regional Center

Location: Southwest corner of E. 96th Street South and South

Garnett Road

Size: 26.7 acres

A. Background

The original Comprehensive Plan Amendment application requested that the planning designation of the total 76 acre church site be amended from *New Neighborhood* to *Regional Center*. With such a large tract of land staff required that the applicant provide a conceptual plan/vision for the entire 76 acre site to ensure compatibility with the surrounding land uses. Staff determined that because there is no clear vision at this time for the redevelopment of the total church site the requested *Regional Center* designation should be limited to Development Area "B" as illustrated on the site plan attached to this staff report. Development Area "A" will remain *New Neighborhood*.

The 26.7 acre site that is subject to this Comprehensive Plan amendment application is located in southeast Tulsa; immediately south of the Creek Turnpike and abuts the Broken Arrow city limits on the east. The land use immediately south of the subject lot is single-family residential; the land use to the west is the existing *Grace Church* campus. The vacant land immediately east of the subject lot within the City of Broken Arrow is designated as *Public Recreation in the* City of Broken Arrow Comprehensive Plan.

The applicant has expressed intent to develop a medical office corridor on the 26.7 acre site. The Tulsa County Floodplain Map illustrates that the eastern portion of the subject tract is located within the floodplain. The applicant has submitted rezoning application (Z-7320) from AG to CO on the 26.7 acre site to support development of a medical office use.

B. Existing Land Use and Growth Designations (Tulsa Comprehensive Plan)

When the new Tulsa Comprehensive Plan was developed and adopted in 2010, the subject tract was designated as an *Area of Growth*:

"The purpose of Areas of Growth is to direct the allocation of resources and channel growth to where it will be beneficial and can best improve access to jobs, housing, and services with fewer and shorter auto trips. Areas of Growth are parts of the city where general agreement exists that development or redevelopment is beneficial. As steps are taken to plan for, and, in some cases, develop or redevelop these areas, ensuring that existing residents will not be displaced is a high priority. A major goal is to increase economic activity in the area to benefit existing residents and businesses, and where necessary, provide the stimulus to redevelop.

Areas of Growth are found throughout Tulsa. These areas have many different characteristics but some of the more common traits are close proximity to or abutting an arterial street, major employment and industrial areas, or areas of the city with an abundance of vacant land. Also, several of the Areas of Growth are in or near downtown. Areas of Growth provide Tulsa with the opportunity to focus growth in a way that benefits the City as a whole. Development in these areas will provide housing choice and excellent access to efficient forms of transportation including walking, biking, transit, and the automobile."

A *New Neighborhood* land use designation was assigned to the area subject to the amendment request at the time of the adoption of the Tulsa Comprehensive Plan in 2010:

"The New Neighborhood Residential Building Block is comprised of a plan category by the same name. It is intended for new communities developed on vacant land. These neighborhoods are comprised primarily of single-family homes on a range of lot sizes, but can include townhouses and low-rise apartments or condominiums. These areas should be designed to meet high standards of internal and external connectivity, and shall be paired with an existing or New Neighborhood or Town Center."

3

C. Proposed Land Use Designation (Tulsa Comprehensive Plan)

The applicant is proposing a Regional Center use designation on the subject site.

"Regional Centers are mid-rise mixed-use areas for large scale employment, retail, and civic or educational uses. These areas attract workers and visitors from around the region and are key transit hubs; station areas can include housing, retail, entertainment, and other amenities. Automobile parking is provided on-street and in shared lots. Most Regional Centers include a parking management district."

D. Zoning and Surrounding Uses:

Location	Existing Zoning	Existing Land Use Designation	Area of Stability or Growth	Existing Use
North	СО	NA	NA	Creek Turnpike
South	AG	New Neighborhood	Area of Growth	Residential/ Vacant
East	Broken Arrow City Limits – A-1	Public Recreation (Broken Arrow Comprehensive Plan)	NA	Vacant/Creek Turnpike
West	AG	New Neighborhood	Area of Growth	Church

E. Applicant's Justification:

As part of the amendment application, the applicant is asked to justify their amendment request. Specifically, they are asked to provide a written justification to address:

1. How conditions on the subject site have changed, as well as those on adjacent properties and immediate area;

Comprehensive Plan Land Use Map Amendment Request Southwest corner of E. 96th Street South and South Garnett Road

- 2. How changes have impacted the subject site to warrant the proposed amendment; and;
- 3. How the proposed change will enhance the surrounding area and the City of Tulsa.

The applicant provided the following justification as part of their application:

"How Conditions of the Subject Area and Surrounding Property have changed

When the property was planned as "New Neighborhood" by the Comprehensive Plan this area was undergoing a transition and at that time most of the growth and development in the area would have been more accurately described characterized as "Regional Center". During the planning process form the Comprehensive and immediately thereafter, most of the recent activity in the area resulted in projects being zoned and/or develop for medical corridor. The completion of these projects evidence the desirability and viability of a "Regional Center" designation in this area.

<u>How those Changes have Impacted the Subject Area to Warrant the Proposed</u> Amendment

The subject area (Development Area "B") is designated as "New Neighborhood" when most of the growth during the planning process for the Comprehensive Plan and immediately thereafter within the area has been more supportive of a land use designation of "Regional Center" based on the development of the medical corridor projects around the subject property.

How the Proposed Change Will Enhance the Surrounding Area and the City of Tulsa

In light of the development patterns of the surrounding area, the request for "Regional Center" planning designation is a further evolution of the Comprehensive Plan, is minor in nature, and will enhance the surrounding area and the City of Tulsa by planning for sufficient densities of mixed use areas. Additionally, this request near the border of the City of Broken Arrow will provide a more compact development pattern which supports the growth of the area and the City of Tulsa in a more sustainable manner.

F. Staff Summary:

The vacant subject lot totaling 26.7 acres was designated as *New Neighborhood* when the Comprehensive Plan was adopted in 2010. The existing church campus west of the site is designated as *New Neighborhood* and the planning area immediately south of the subject site is designated as *New Neighborhood*, then *Neighborhood Center*. Since 2010 there have been no noted changes in zoning and land use designations in the area surrounding the subject site.

Grace Church immediately west of the subject site is not a typical neighborhood church with a seating capacity of 500 or fewer persons. In a statement provided on their website *Grace Church* indicates that the existing church campus contains over 180,000 square feet of building space. It appears that the existing church facilities include a gym; an auditorium; a chapel for weddings and funerals; a bookstore and a coffee shop.

The size and level of services provided on the abutting church campus may no longer be appropriate within a residential neighborhood setting; therefore a residential neighborhood may no longer be suitable for the 26.7 acre subject lot abutting the existing church site. The *Regional Center* designation would be compatible with the existing the *Grace Church* campus abutting the subject lot on the west.

The applicant makes the case that the subject area was designated as *New Neighborhood* although most of the growth during the planning process for the Comprehensive Plan and immediately thereafter within the area has been more supportive of a land use designation of *Regional Center* based on the development of medical corridor projects around the subject property. During a site visit staff noted that there is a considerable amount of medical office use north and west of the subject tract along the E 91st St S corridor. The typical land uses within the surrounding *Regional Center* designation include mixed-use centers containing hospitals, retail/commercial, specialized and general medical services and urgent care clinics.

The applicant has expressed intent to develop medical/office space and commercial uses on the subject site. The proposed *Regional Center* designation appears to be consistent with the land use and development patterns in the surrounding area; and a *Regional Center* land use designation on the subject site would be an extension of the existing *Regional Center* north of the Creek Turnpike along the E 91st St S corridor.

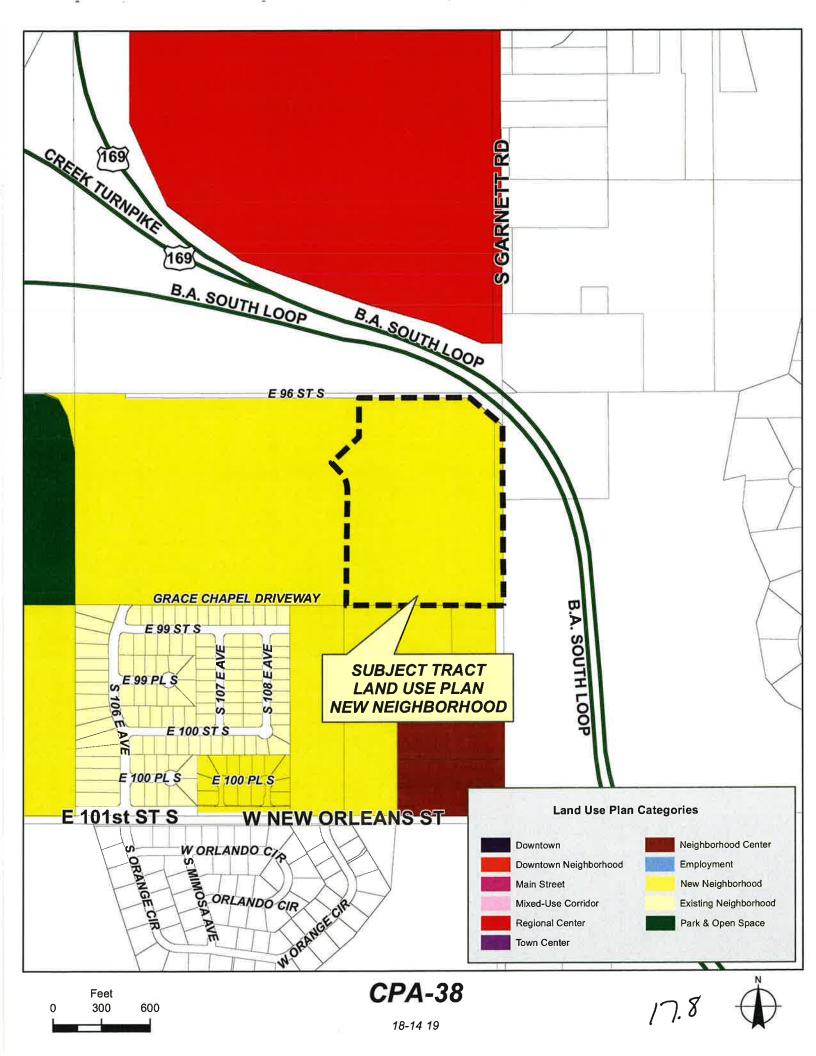
Grace Chapel Driveway a private road maintained by *Grace Church* provides motorist with a connection between S Garnett Rd and the residential subdivision southeast of the subject site. The submitted Conceptual Plan proposes a public roadway for a portion of the private drive within Development Area "B". The proposed plan also provides a

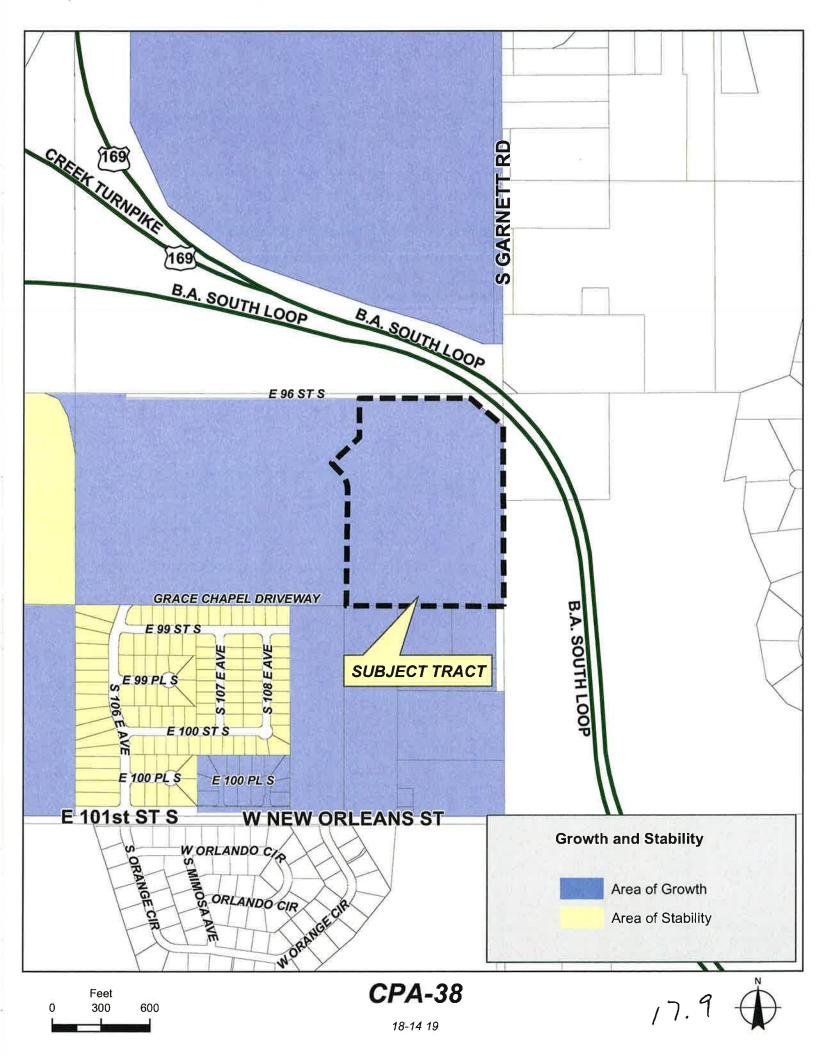
connection to E 96th St S from Grace Chapel Driveway (a private road). The proposed connection between Grace Chapel Driveway and E 96th St S will provide motorist with additional access to E 96th St S.

The subject lot is designated as an *Area of Growth*. *Areas of Growth* are parts of the city where general agreement exists that development or redevelopment is beneficial. A major goal in an *Area of Growth* is to increase economic activity in the area to benefit existing residents and businesses, and where necessary, provide the stimulus to redevelop. The proposed *Regional Center* designation as submitted by the applicant would introduce medical office development into the planning area which has the potential to stimulate economic development, job growth and a new demand for housing in the surrounding area.

II. STAFF RECOMMENDATION

• Staff recommends **Approval** of the *Regional Center* designation as submitted by the applicant.







Feet 0 300 600



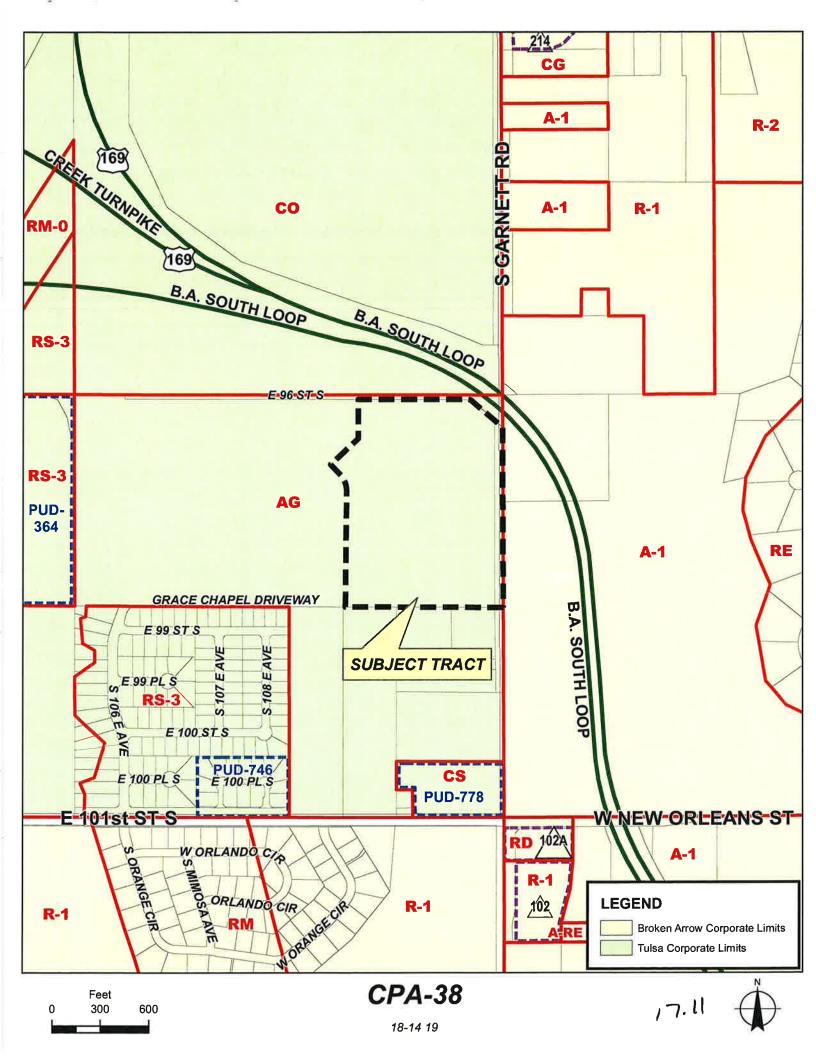
CPA-38

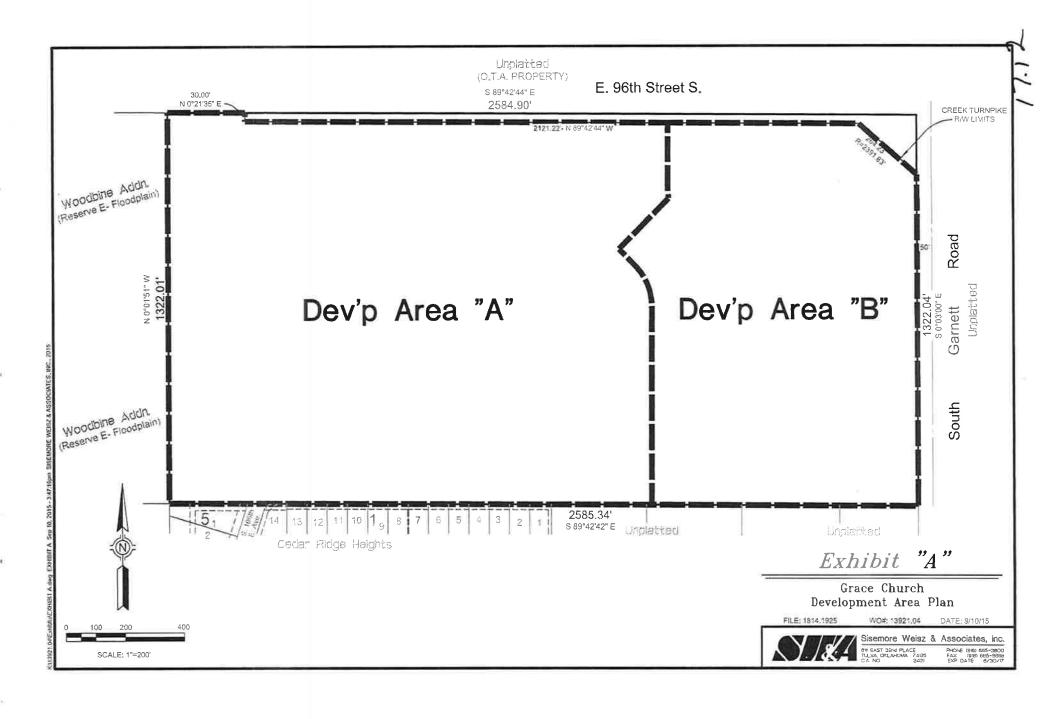
18-14 19

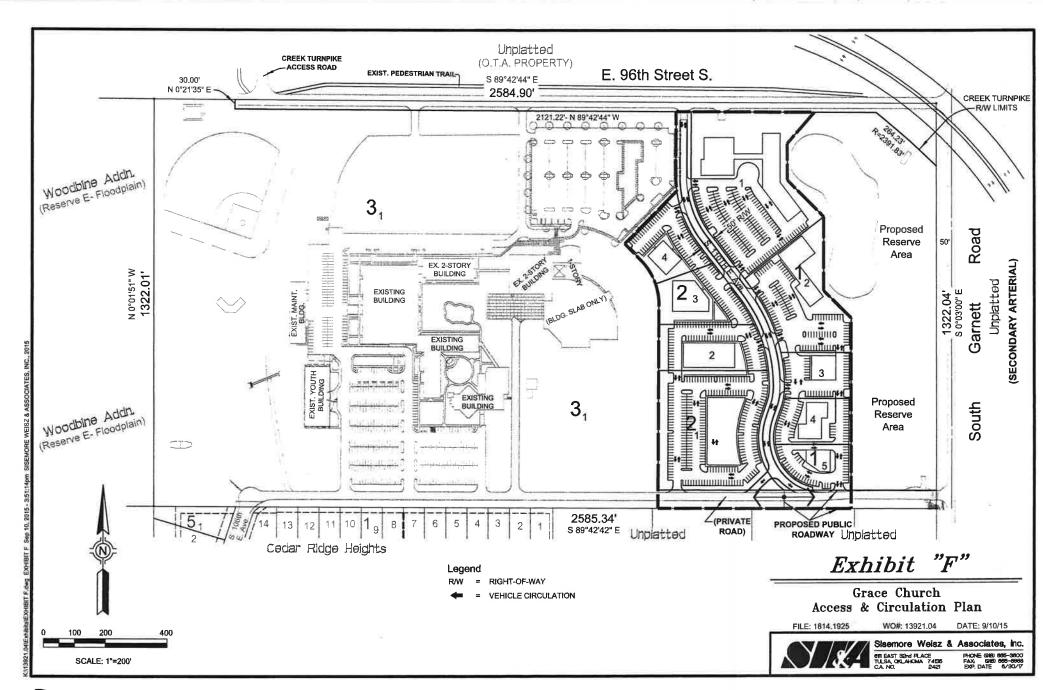
Note: Graphic overlays may not precisely align with physical features on the ground.

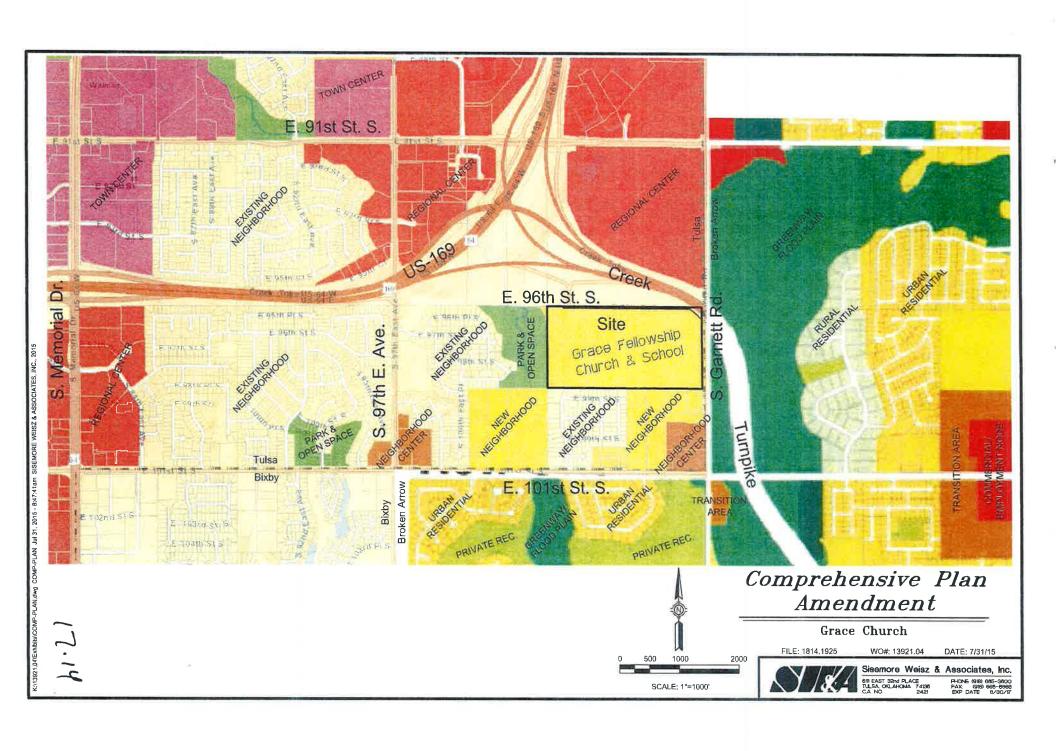
Aerial Photo Date: March 2014 7. 10

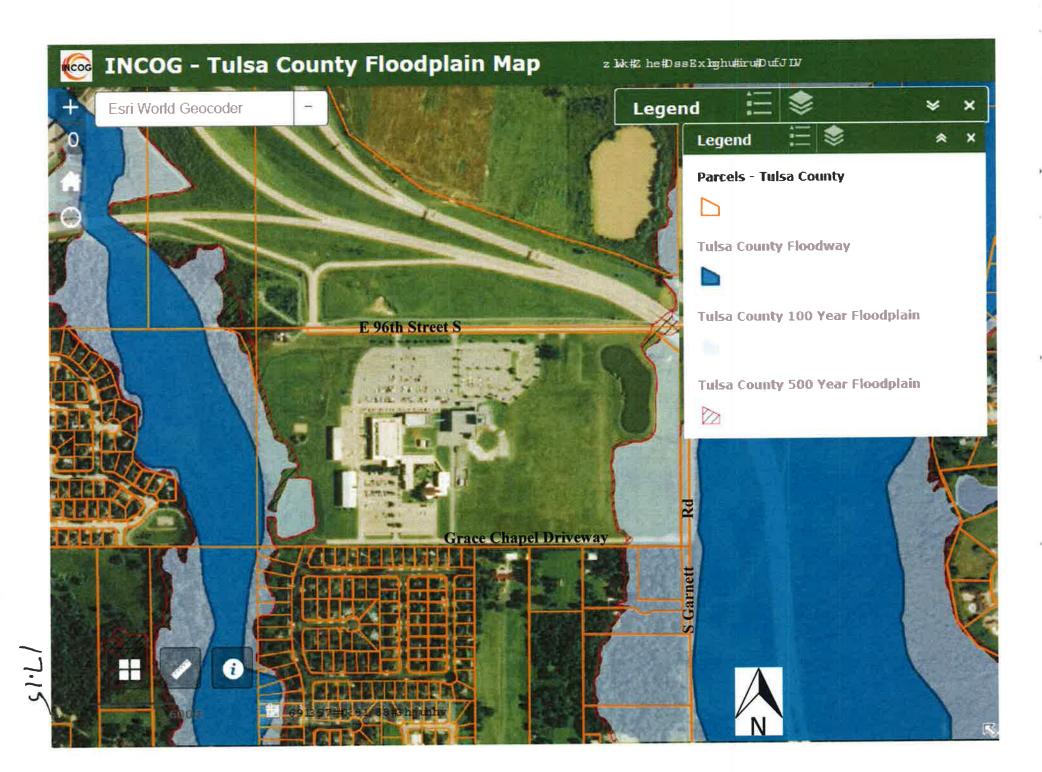












RESOLUTION

TULSA METROPOLITAN AREA PLANNING COMMISSION

Resolution No.: 2710:944

A RESOLUTION OF THE TULSA METROPOLITAN AREA PLANNING COMMISSION, PURSUANT TO TITLE 19 OKLAHOMA STATUTES, SECTION 863.7; AMENDING THE TULSA COMPREHENSIVE PLAN BY ADOPTING AN AMENDMENT (CPA-38) TO THE LAND USE MAP OF THE TULSA COMPREHENSIVE PLAN.

WHEREAS, the Tulsa Metropolitan Area Planning Commission is required to prepare, adopt and amend, as needed, a master plan, also known as a comprehensive plan, for the Tulsa metropolitan area, in accord with Title 19 Oklahoma Statutes, Section 863.7; and

WHEREAS, the purpose of such a comprehensive plan is to bring about coordinated physical development of an area in accord with present and future needs and is developed so as to conserve the natural resources of an area, to ensure the efficient expenditure of public funds, and to promote the health, safety, convenience, prosperity, and general welfare of the people of the area; and

WHEREAS, pursuant to Title 19 Oklahoma Statutes, Section 863.7, the Tulsa Metropolitan Area Planning Commission did, by Resolution on the 29th of June 1960, adopt a Comprehensive Plan for the Tulsa Metropolitan Area, which was subsequently approved by the Mayor and Board of Commissioners of the City of Tulsa, Oklahoma, and by the Board of County Commissioners of Tulsa County, Oklahoma, and was filed of record in the Office of the County Clerk, Tulsa, Oklahoma, all according to law, and which has been subsequently amended; and

WHEREAS, the Tulsa Metropolitan Area Planning Commission did, by Resolution on the 6th of July 2010, adopt an amendment to the Comprehensive Plan for the Tulsa Metropolitan Area, which pertains only to those areas within the incorporated City limits of the City of Tulsa, known as the Tulsa Comprehensive Plan, which was subsequently approved by the Tulsa City Council on the 22nd of July 2010, all according to law, and which has been subsequently amended; and

WHEREAS, on September 10, 2015, the owners of properties identified on the attached map as CPA-38 applied for an amendment of the Tulsa Comprehensive Plan to change the land use designation of the property on the Land Use Map; and

WHEREAS, a public hearing was held on November 18, 2015 and after due study and deliberation, this Commission deems it advisable and in keeping with the purpose of

this Commission, as set forth in Title 19 Oklahoma Statutes, Section 863.7, to adopt the amendment to the Tulsa Comprehensive Plan, as hereafter described.

CPA-38: Amend designation on the Land Use Map from "New Neighborhood" to "Regional Center" on approximately 26.7 acres located at the southwest corner of East 96th Street South and South Garnett Road.

NOW THEREFORE, BE IT RESOLVED, by the Tulsa Metropolitan Area Planning Commission:

- Section 1. That the Tulsa Comprehensive Plan, as adopted by the Tulsa Metropolitan Area Planning Commission on July 6, 2010 and as amended from time to time, shall be and is hereby amended, to include the amendment as described above.
- Section 2. That a true and correct copy of the pertinent portion of the Land Use Map, showing the amendment, is attached to this Resolution.
- Section 3. That upon adoption by the Tulsa Metropolitan Area Planning Commission, this Resolution shall be transmitted and submitted to the City Council of the City of Tulsa for its consideration, action and requested approval within forty-five (45) days of its submission.
- Section 4. That upon approval by the Tulsa City Council, or should the City Council fail to act upon this amendment to the Tulsa Comprehensive Plan within forty-five (45) days of its submission, it shall be deemed approved with the status of an official plan and immediately have full force and effect.

ADOPTED on this 18th day of November, 2015, by a majority of the full membership of the Tulsa Metropolitan Area Planning Commission, including its *ex officio* members.

Michael Covey, Chairman	_
Tulsa Metropolitan Area Planning Commission	1

ATTEST:

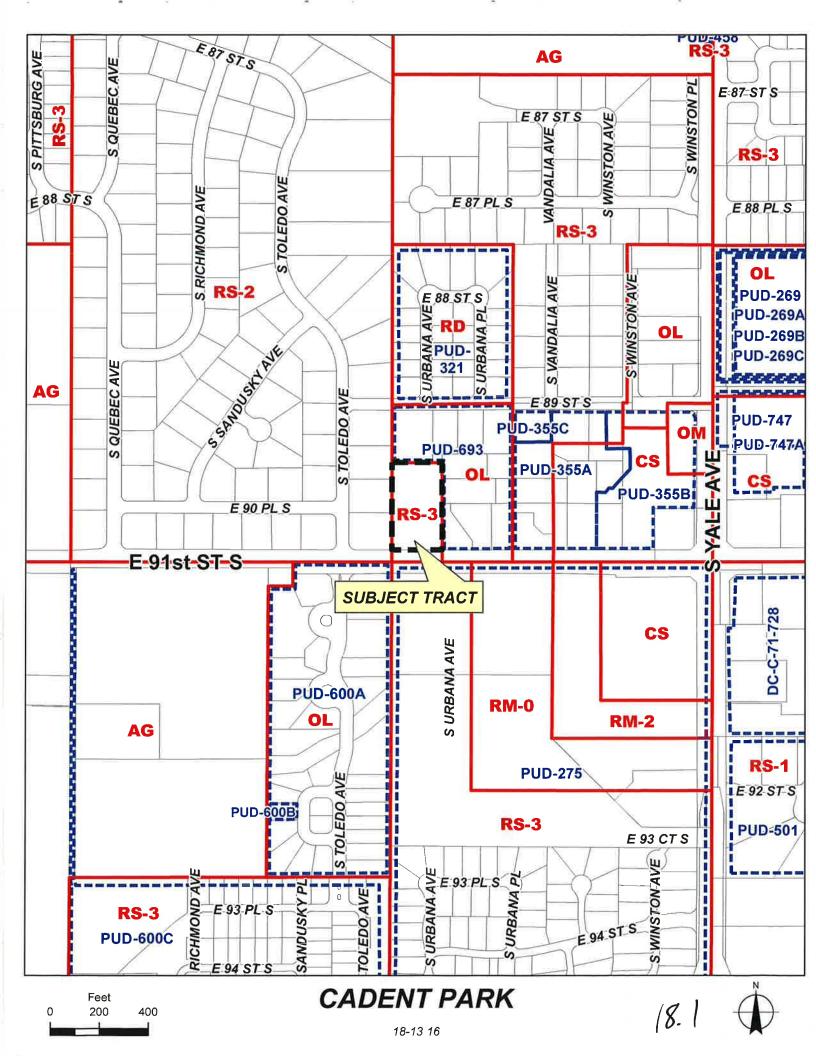
Ryon Stirling, Secretary
Tulsa Metropolitan Area Planning Commission


ATTESTATION AND CERTIFICATION TULSA METROPOLITAN AREA PLANNING COMMISSION

STATE OF OKLAHOMA)			
COUNTY OF TULSA) ss.			
To The City Clerk of the City of T	Γulsa and the	e County Clerk of Tulsa Cour	nty:
I, Michael Covey, Chairman Commission, certify on this 18 nd day of and amendments to the Tulsa Comprehe and correct copy of the Resolution and adopted by the Tulsa Metropolitan Area	f November, ensive Plan a amendment	, 2015 that the foregoing Reattached to this Resolution are to the Tulsa Comprehensive	solution re a truc
		ovey, Chairman opolitan Area Planning Comr	nission
Subscribed and sworn to before m	ne on this	day of	2015.
		Notary Public	
My Commission Expires:	1		
Commission No.:		_	

APPROVAL OF THE TULSA CITY COUNCIL

APPROVED by the City Counci day of2015.	l of the City	of Tulsa, Oklahoma o	on this
APPROVED AS TO FORM:	Phil Lakin	, Jr., Chair of the City	Council
Assistant City Attorney			
ATTESTATION CITY COUNCIL			
STATE OF OKLAHOMA) SS. COUNTY OF TULSA)			
To The City Clerk of the City of	Tulsa and th	ne County Clerk of Tul	lsa County:
I, Phil Lakin, Jr., Chair of the Ciron this day of amendment to the Tulsa Comprehensive correct copy of the Resolution and an approved by the City Council of the City	20_ ve Plan attac mendment t	that the foregoing ched to this Resolution	Resolution and are a true and
	Phil Lakin	, Jr., Chair of the City	Council
Subscribed and sworn to before r	ne on this _	day of	2015.
		Notary Public	
My Commission Expires:		_	
Commission No.:		-	







(.8)

Note: Graphic overlays align with physical featu

Aerial Photo Date: March 2014

CADENT PARK Note: Calling William Will



Feet 0

Tulsa Metropolitan Area Planning Commission

Case: Winchester Park

Preliminary Plat

Hearing Date: November 18.2015

Case Report Prepared by:

Diane Fernandez

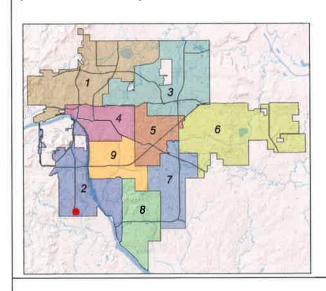
Owner and Applicant Information:

Applicant: Carl Cannizzaro, The BDB

Engineering Group

Owner: Maybelle Hills LLC

<u>Location Map:</u> (shown with City Council Districts)



Applicant Proposal: Preliminary Plat

Approval

Tract Size: 48.55 acres

Location: South of 86th Street South, West

of South Maybelle Avenue

Zoning: RS-3

Staff Recommendation:

Staff recommends Approval.

City Council District: 2

Councilor Name: Jeannie Cue

County Commission District: 2

Commissioner Name: Karen Keith

EXHIBITS:

INCOG Aerial
INCOG Case Map
Subdivision Map
Growth and Stability Map
Land Use Map
City Limits Map

PRELIMINARY SUBDIVISION PLAT

<u>Winchester Park -</u> (CD 2) South of 86th Street South, West of South Maybelle Avenue

The plat consists of 175 Lots, 5 Blocks, on 48.5 acres.

The following issues were discussed November 5, 2015, at the Technical Advisory Committee (TAC) meeting:

- Zoning: The property is zoned RS-3. There is an agreement with the developer and Engineering Services about how Maybelle Avenue will be improved. This needs to be defined. All Reserve Areas need to be shown on the plat and defined in the covenants.
- 2. Streets: Call out full road width at the intersection of Reserve D with Maybelle Avenue. Only the lanes to the north of the island are called out. Where has Reserve D been defined in the covenants? What is its purpose? Generally streets in reserve areas are private. Add note on the face of plat "All streets are public." Remove Section 1.1.9 from covenants. There are no "Limits of No Access" on this plat.
- Sewer: Many of the easements are too narrow and must be enlarged. The existing 10 inch sanitary sewer line is deep and we will not allow encroachment into the easement by other utilities. In Block 3, an 11 foot back to back utility easement is the minimum required, if the other utilities can serve the lots without getting into the sanitary sewer easement. Where the existing sanitary sewer main is over 16 feet deep, another 8 inch sanitary sewer lateral line must be installed in order to serve the neighboring The utility easement in Reserve C must be a minimum of 11 feet instead of 5 feet that is shown. Reserve A will require a 17.5 foot u/e instead of the 11 foot that is shown on the plat. Reserve B will require an 11 foot u/e. Additional easements are needed and need to be approved through Development Services. If the existing sanitary sewer line exceeds 16 feet in depth then service connections for adjacent lots will not be allowed. Another 8 inch sewer lateral line will be required to provide service to those lots. Address Reserves in Deed of Dedication. Lampholes are only allowed on runs of pipe less than 100 feet from the downstream manhole. The proposed Lift Station in the development to the east has not been approved and we have yet to see plans for it. Suggest you contact Bob Shelton to check on status of City of Tulsa projects that may be proposed down stream of your development. All platted lots within the development must have access to a sanitary sewer main for services before the plat can be approved.
- 4. Water: Add a minimum 17.5 foot utility easement along public roadways. The dead end waterline segment on Line C will not be allowed. It must be looped back out and tied to Line D. Install proposed water main lines 8

inches off of the property lines, inside the street right of way. Show future water service conduits for the proposed lots.

- The owner of the Texas pipeline easement needs to be Storm Drainage: contacted so their line can be identified as to size, type, and structural clearances, etc. (A release letter will be required from the company.) Plans are to be submitted and approved through the IDP process. A storm water pollution prevention plan will be required and will be prepared per OKR10, September 2012. Storm water detention ponds will be required for the proposed subdivision, and designed pursuant to City Criteria and be contained in designated Reserve areas and identified as storm water detention pond easements. The pond design may include overland drainage easements required for emergency overflow relief from the pond. Drainage plan shall identify and design for all offsite drainage that enters the proposed subdivision. Preliminary plans show grading and discharging on ODOT right of way. A permit will need to be obtained from ODOT. A detention pond is discharging on ODOT property accordingly the drainage report will need to be submitted to ODOT for approval. Section 1.3.1 of the covenants should say "On the Owners' Lot". Sections which reference the "Department of Public Works" should be changed to say "City of Tulsa". Overland drainage easements may be required at storm sewer sump locations. Sumps should be designed to allow for emergency drainage relief due to inlet clogging or pipe failure. The dedication of Reserve B needs to be clarified for usage.
- 6. Utilities: Telephone, Electric, Gas, Cable, Pipeline, Others: Additional and wider easements may be necessary.
- 7. Other: Fire: Cul de sac will need to meet the requirements of the International Fire Code 2009 ed. Section D103.4. A fire hydrant will be required within 60 feet of any structure as the hose lay.
- 8. Other: GIS: Remove parcel lines in location map. Label unplatted land. Add missing subdivisions. Label project location and US Highway 75. Add City of Tulsa in subtitle for plat. Provide individual lot addresses. Submit control data sheet. Provide street names. State/provide basis of bearing. Show scale both written and graphically. Readdress block and lot numbers for blocks 1 and 3. Provide street names on final plat. Indicate purpose of Reserve B. Define in Deed of Dedication. Many of the proposed easements are inadequate in dimensions, the minimum permitted dimension is 11 foot. An IDP permit is required for this project. The IDP permit must be officially signed and approved with an accompanying release letter before final approval of the plat.

Staff recommends **APPROVAL** of the preliminary subdivision plat with the TAC recommendations and the special and standard conditions listed below.

Waivers of Subdivision Regulations:

1. None requested.

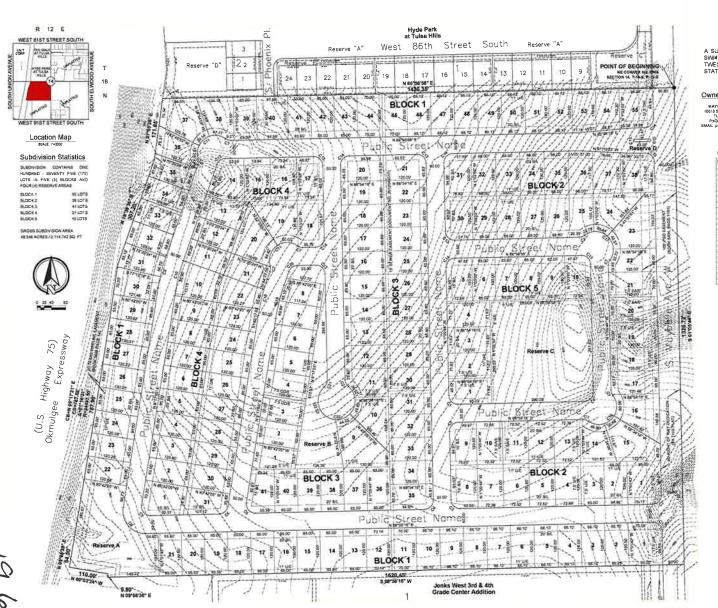
Special Conditions:

1. The concerns of the Development Services and Engineering Services staffs must be taken care of to their satisfaction.

Standard Conditions:

- Utility easements shall meet the approval of the utilities. Coordinate with Subsurface Committee if underground plant is planned. Show additional easements as required. Existing easements shall be tied to or related to property line and/or lot lines.
- 2. Water and sanitary sewer plans shall be approved by the Public Works Department prior to release of final plat. (Include language for W/S facilities in covenants.)
- 3. Pavement or landscape repair within restricted water line, sewer line, or utility easements as a result of water or sewer line or other utility repairs due to breaks and failures shall be borne by the owner(s) of the lot(s).
- 4. Any request for creation of a Sewer Improvement District shall be submitted to the Public Works Department Engineer prior to release of final plat.
- 5. Paving and/or drainage plans (as required) shall be approved by the Public Works Department.
- 6. Any request for a Privately Financed Public Improvement (PFPI) shall be submitted to the Public Works Department.
- 7. A topography map shall be submitted for review by TAC (Subdivision Regulations). (Submit with drainage plans as directed.)
- 8. Street names shall be approved by the Public Works Department and shown on plat.
- 9. All curve data, including corner radii, shall be shown on final plat as applicable.
- 10. Bearings, or true N/S, etc., shall be shown on perimeter of land being platted or other bearings as directed by the County Engineer.
- 11. All adjacent streets, intersections and/or widths thereof shall be shown on plat.
- 12. It is recommended that the developer coordinate with the Public Works Department during the early stages of street construction concerning the ordering, purchase and installation of street marker signs. (Advisory, not a condition for plat release.)

- 13. It is recommended that the applicant and/or his engineer or developer coordinate with the Tulsa City/County Health Department for solid waste disposal, particularly during the construction phase and/or clearing of the project. Burning of solid waste is prohibited.
- 14. The method of sewage disposal and plans therefor shall be approved by the City/County Health Department. [Percolation tests (if applicable) are required prior to preliminary approval of plat.]
- 15. The owner(s) shall provide the following information on sewage disposal system if it is to be privately operated on each lot: type, size and general location. (This information to be included in restrictive covenants on plat.)
- 16. The method of water supply and plans therefor shall be approved by the City/County Health Department.
- 17. All lots, streets, building lines, easements, etc., shall be completely dimensioned.
- 18. The key or location map shall be complete.
- 19. A Corporation Commission letter, Certificate of Non-Development, or other records as may be on file, shall be provided concerning any oil and/or gas wells before plat is released. (A building line shall be shown on plat on any wells not officially plugged. If plugged, provide plugging records.)
- 20. A "Letter of Assurance" regarding installation of improvements shall be provided prior to release of final plat. (Including documents required under 3.6.5 Subdivision Regulations.)
- 21. Applicant is advised of his responsibility to contact the U.S. Army Corps of Engineers regarding Section 404 of the Clean Waters Act.
- 22. All other Subdivision Regulations shall be met prior to release of final plat.
- 23. All PUD standards and conditions shall be included in the covenants of the plat and adequate mechanisms established to assure initial and continued compliance with the standards and conditions.
- 24. Private streets shall be built to City or County standards (depending upon the jurisdiction in which the plat is located) and inspected and accepted by same prior to issuance of any building permits in the subdivision.



PRELIMINARY PLAT

Winchester Park

A SUBDIVISION OF THE NORTH HALF OF THE SOUTHWEST QUARTER (N/2 SWM), SECTION FOURTEEN (14), TOWNSHIP EIGHTEEN (18) NORTH, RANGE TWELVE (12) EAST OF THE INDIAN BASE AND MERIDIAN, TULSA COUNTY, STATE OF OKLAHOMA, ACCORDING TO THE U.S. GOVERNMENT SURVEY THEREOF

Owner / Developer

MAYBELLE HILLS, LLC 10618 SOUTH WINSTON OT TULSA, CK 74137 PHONE (918) 809-4372 EMAIL puma74011@yshoo.com

Engineer THE BOS CHICK THE BOS

OUTH 100TH EAST AVENUE: 5TE 100 TULSA, OCA-HOMA 74146 FINCHE (1918) 320-2456 EMAIL CHIEGORGE (1918) 420-2457 CA #6012 EMPHER 2-00-2077 CA #6012 EMPHER 2-00-2077 CA #6012 EMPHER 2-00-2077

Curve Table

CURVE	ARC LENGTH	BUILDAR	DELTA ANGLE	
Ct	39.24	25.07		
C2	39 30	25.00	80'0402"	
CE	30.24	29.20	WE 10 14.	
C4	39.50	25.00	30.0425.	
Ct	43.18	25.00	100"19'37"	
CF	34.79	20.00	79"40"23"	
CI	18.00	25.50	36'58'12"	
CE	110.37	83.00	100'19'37'	
CB .	94.94"	121 00	10-21411	
C10	KS 90	473.00	10'2141'	
CII	124.82	90.00	143'01'45'	
C12	30.23	25 50	89"17'22"	
C13	39.25	20.00	89.35.18.	
C14	28.29	25-00	30.0545	
C15	11.00	3.50	180'0200'	
C16	142.90	50.00	163'4825'	
C17	142.83	\$0.00	163747/417	
C14	103.90	575.00	10/21/41	
C19	94 SK	151.02	10-2141	
C29	30.23	29.00	69"1772"	
CI1	21 (0)	20.00	49130'26"	
C22	253.22	82.00	379'0093'	

Monumentation

Surveyor

ATLAS LAND OFFICE, LLC

ALL CORNERS BHOWN HEREDRINGS WITH A USBO A SET . 15" ETEEL PAR WITH A PLASTIC CAP STAMPED ATLAS 6752" AT ALL CORNERS

Notes

ADDRESS SHOWN ON THIS PLAT WERE ACCURATE AT THE TIME THIS PLAT WAS LOCALING AND SHOULD NEVER BE RELIED ON LEGAL THE COLUMN OF THE PER PER PELIED ON LEGAL THE COLUMN OF THE PER PER PELIED ON LEGAL THE COLUMN OF THE PER PE

ENDORS	FINAL PLAT EMENT OF APPROVAL
TULSA METROPOL	ITAN AREA PLANNING COMMISSION
APPROVAL DATE	-
	TMAPSINGOG
	CITY ENGINEER
	CHANNAN
	MAYOR
	ATTEST CITY CLERK
	DTYATTORNEY
	F THIS FINAL PLAT WILL EXPIRE ONE

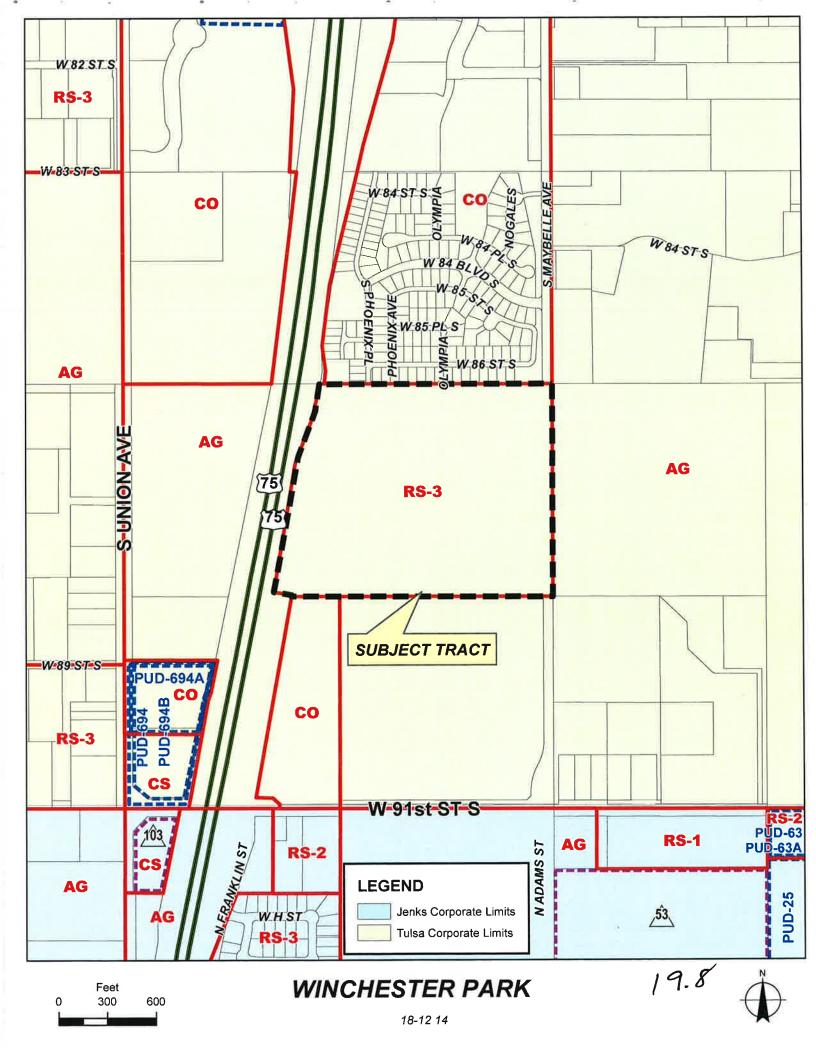
Preliminary Plat Prepared 9/8/15 Winchester Park

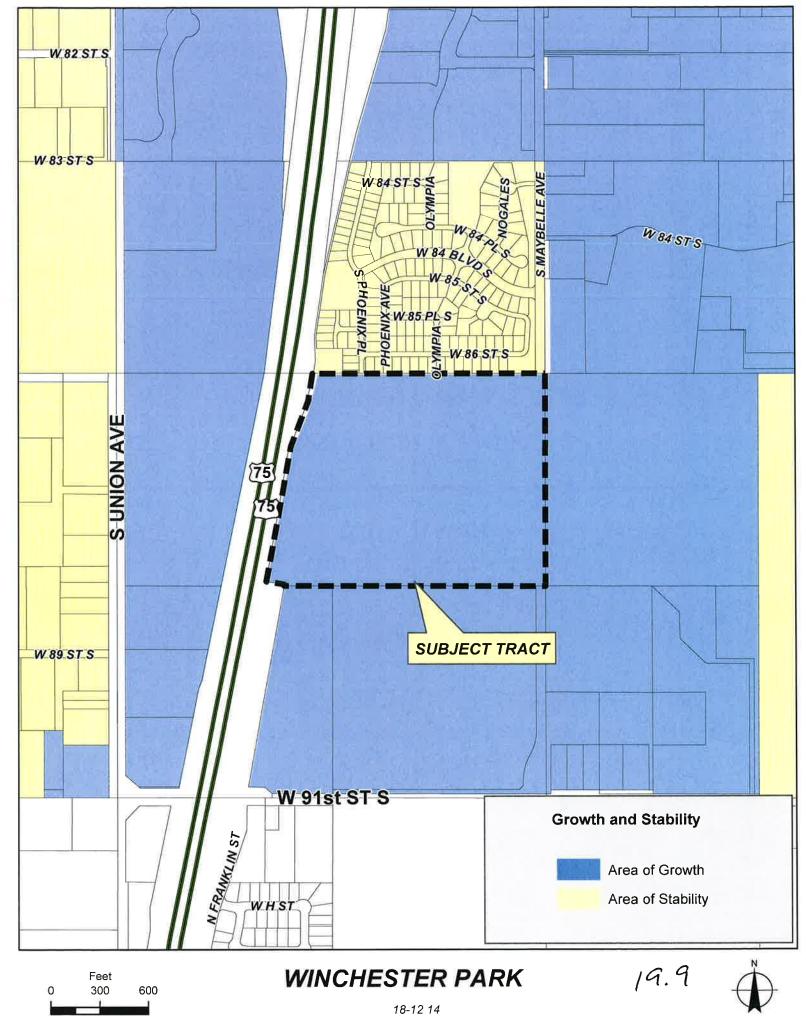


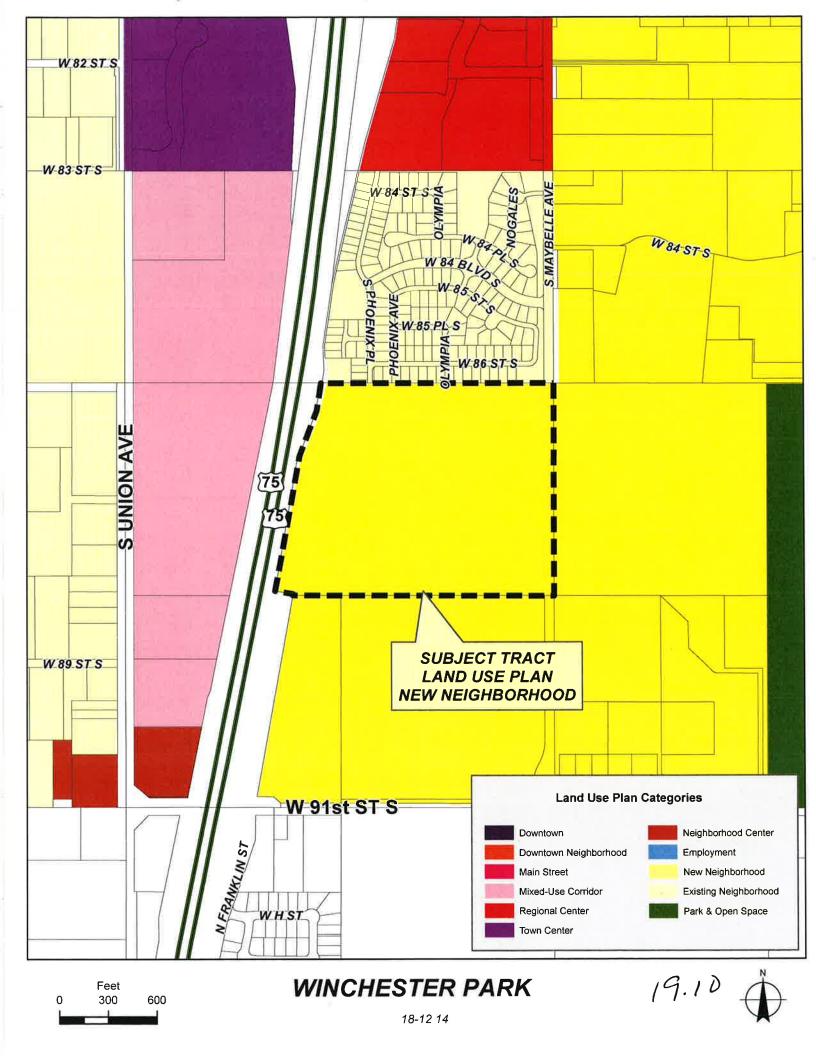
Feet 300 600

WINCHESTER PARK

Note: Graphic overlays may not precisely align with physical features on the ground. Aerial Photo Date: March 2014









<u>Case</u>: Huntington Park Preliminary Plat

Hearing Date: November 18, 2015

Case Report Prepared by:

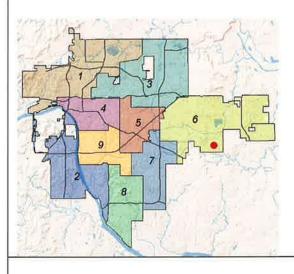
Diane Fernandez

Owner and Applicant Information:

Applicant: Mark Capron, Sisemore Weisz and Associates

Owner: Lynn Lane 44 LLC

<u>Location Map:</u> (shown with City Council Districts)



Applicant Proposal:

Tract Size: 38,4 acres

Location: South of the southeast corner of East 41st Street South and South 177th East Avenue

Zoning: Planned Unit Development

Staff Recommendation:

Staff recommends Approval.

City Council District: 6

Councilor Name: Connie Dodson

County Commission District: 1

Commissioner Name: John Smaligo

EXHIBITS:

INCOG Aerial
INCOG Case Map
Subdivision Map
Growth and Stability Map
Land Use Map

PRELIMINARY SUBDIVISION PLAT

Huntington Park (revised) - (CD 6)

South of the southeast corner of East 41st Street South and South 177th East Avenue

This plat consists of 141 Lots, 10 Blocks, on 38.4 acres.

The following issues were discussed November 5,, 2015, at the Technical Advisory Committee (TAC) meeting:

- 1. Zoning: The property is zoned PUD 816 (RS-4 underlying).
- 2. Streets: Delete words "w/median from access. Show the median and put it in a Reserve and add reserve in covenants. Add section on Limits of No Access in covenants. Delete Section 1.1 Mutual Access Easements or show mae's on face of plat..
- 3. Sewer: If there will be a wall placed within the 5 fool easement (FL/E) located along South 177th East Avenue, then we will require a 20 foot perimeter easement instead of the 17.5 foot shown on the face of the plat. The 11 foot utility easement shown along the north boundary of Lot 8, Block 5, is not wide enough to accommodate the proposed sanitary sewer main. Increase the easement to at least 15 feet, or wider if other utilities will be sharring that easement. Center the pipe within the 15 foot easement. In Section I-P, Reserve "B, C and Open Space", reference was made to a section titled "Reservation of Rights and Covenant as to Obstructions" but it does not appear. That needs to be further explained in relation to utilities use within the Reserve areas. The following fees will be assessed for the entire acreage: \$700/acre Broken Arrow Excess capacity fees; administration fees for the City of Tulsa; Trinity Creek Payback contract fees; Stone Creek Farms Lift Station Use Fees of \$3936/acre; and City of Tulsa lift station relief fees of \$150/acre. To be assessed during development approval.
- **4. Water:** Along the public roadways in the development site a 17.5 foot utility easement is needed for installing a water main line 8 feet off of the property line. Show future water service conduits for the proposed lots.
- 5. Storm Drainage: Plans are to be submitted and approved through the IDP process...A Storm Water Pollution Prevention Plan will be required and will be prepared per OKR10.September 2012. Storm water detention pond will be required, for the proposed subdivision, and designed pursuant to City Criteria and be contained in designated Reserve Areas and identified as Storm Water Detention Pond Easements. The pond designs may include Overland Drainage Easements required for Emergency Overflow Relief from the pond. Drainage plan shall identify and design for all offsite drainage that enters the proposed subdivision. Overland drainage easements may be required at storm sewer sump locations; sumps should be designed to allow for emergency drainage relief due to inlet clogging or pipe failure. The concept plan needs to clearly identify the ability of conveying all storm water flows and detention pond discharges within designed easements through the

future Huntington Park II. Reserve B needs to be identified on the plan. Section E, in the Covenants should start off with "Each". Section O-3 in the Covenants which reference the "Department of Public Works" should be changed to City of Tulsa. Section E and Section K say the same.

- 6. Utilities: Telephone, Electric, Gas, Cable, Pipeline, Others: PSO has overhead lines east and west. Additional easements may be needed. The entryways may need to be changed as they do not include reserves.
- 7. Other: Fire: Fire hydrants will be required along 177th East Avenue fronting the developed area and spaced 500 feet apart.
- 8. Other: GIS: Provide individual lot addresses. Submit control data sheet. State/provide basis of bearing. Graphically show all pins found or set for plat. Spell out unplatted property in location map. Need address caveat. An IDP (infrastructure development plan) is required for this project.

Staff recommends **APPROVAL** of the preliminary subdivision plat with the TAC recommendations and the special and standard conditions listed below.

Waivers of Subdivision Regulations:

1. None requested.

Special Conditions:

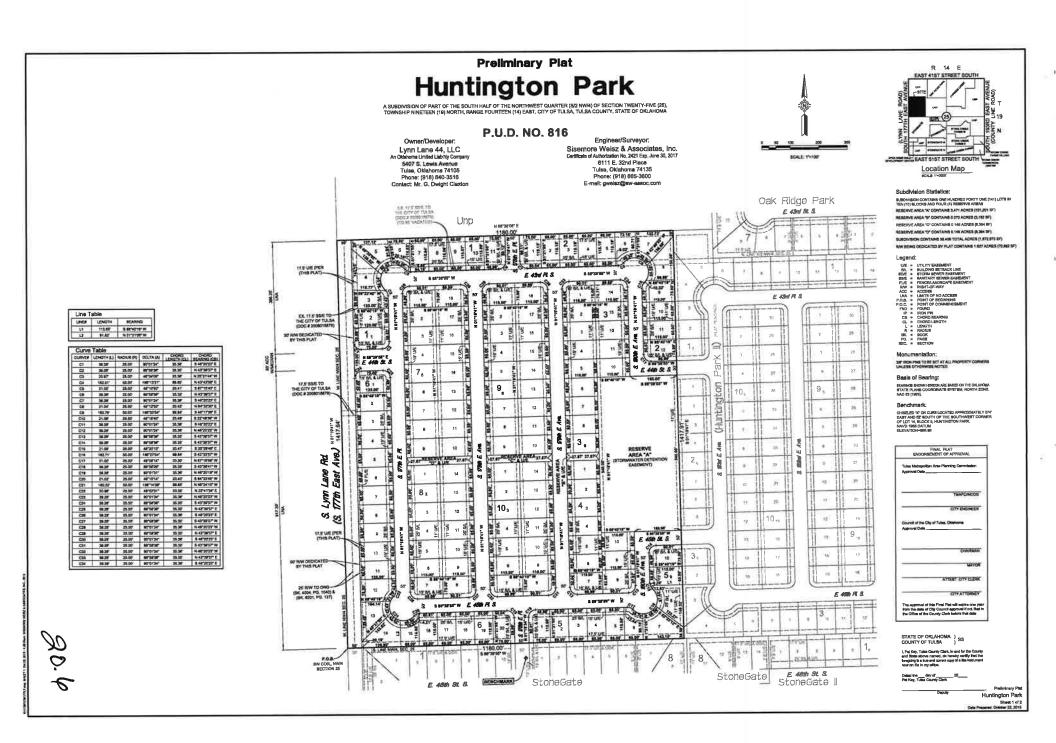
1. The concerns of the Development Services and Engineering Services staffs must be taken care of to their satisfaction.


Standard Conditions:

- 1. Utility easements shall meet the approval of the utilities. Coordinate with Subsurface Committee if underground plant is planned. Show additional easements as required. Existing easements shall be tied to or related to property line and/or lot lines.
- 2. Water and sanitary sewer plans shall be approved by the Public Works Department prior to release of final plat. (Include language for W/S facilities in covenants.)
- 3. Pavement or landscape repair within restricted water line, sewer line, or utility easements as a result of water or sewer line or other utility repairs due to breaks and failures shall be borne by the owner(s) of the lot(s).
- 4. Any request for creation of a Sewer Improvement District shall be submitted to the Public Works Department Engineer prior to release of final plat.
- 5. Paving and/or drainage plans (as required) shall be approved by the Public Works Department.
- 6. Any request for a Privately Financed Public Improvement (PFPI) shall be submitted to the Public Works Department.

- 7. A topography map shall be submitted for review by TAC (Subdivision Regulations). (Submit with drainage plans as directed.)
- 8. Street names shall be approved by the Public Works Department and shown on plat.
- 9. All curve data, including corner radii, shall be shown on final plat as applicable.
- 10. Bearings, or true N/S, etc., shall be shown on perimeter of land being platted or other bearings as directed by the County Engineer.
- 11. All adjacent streets, intersections and/or widths thereof shall be shown on plat.
- 12. It is recommended that the developer coordinate with the Public Works Department during the early stages of street construction concerning the ordering, purchase and installation of street marker signs. (Advisory, not a condition for plat release.)
- 13. It is recommended that the applicant and/or his engineer or developer coordinate with the Tulsa City/County Health Department for solid waste disposal, particularly during the construction phase and/or clearing of the project. Burning of solid waste is prohibited.
- 14. The method of sewage disposal and plans therefor shall be approved by the City/County Health Department. [Percolation tests (if applicable) are required prior to preliminary approval of plat.]
- 15. The owner(s) shall provide the following information on sewage disposal system if it is to be privately operated on each lot: type, size and general location. (This information to be included in restrictive covenants on plat.)
- 16. The method of water supply and plans therefor shall be approved by the City/County Health Department.
- 17. All lots, streets, building lines, easements, etc., shall be completely dimensioned.
- 18. The key or location map shall be complete.
- 19. A Corporation Commission letter, Certificate of Non-Development, or other records as may be on file, shall be provided concerning any oil and/or gas wells before plat is released. (A building line shall be shown on plat on any wells not officially plugged. If plugged, provide plugging records.)
- 20. A "Letter of Assurance" regarding installation of improvements shall be provided prior to release of final plat. (Including documents required under 3.6.5 Subdivision Regulations.)
- 21. Applicant is advised of his responsibility to contact the U.S. Army Corps of Engineers regarding Section 404 of the Clean Waters Act.

- 22. All other Subdivision Regulations shall be met prior to release of final plat.
- 23. All PUD standards and conditions shall be included in the covenants of the plat and adequate mechanisms established to assure initial and continued compliance with the standards and conditions.
- 24. Private streets shall be built to City or County standards (depending upon the jurisdiction in which the plat is located) and inspected and accepted by same prior to issuance of any building permits in the subdivision.

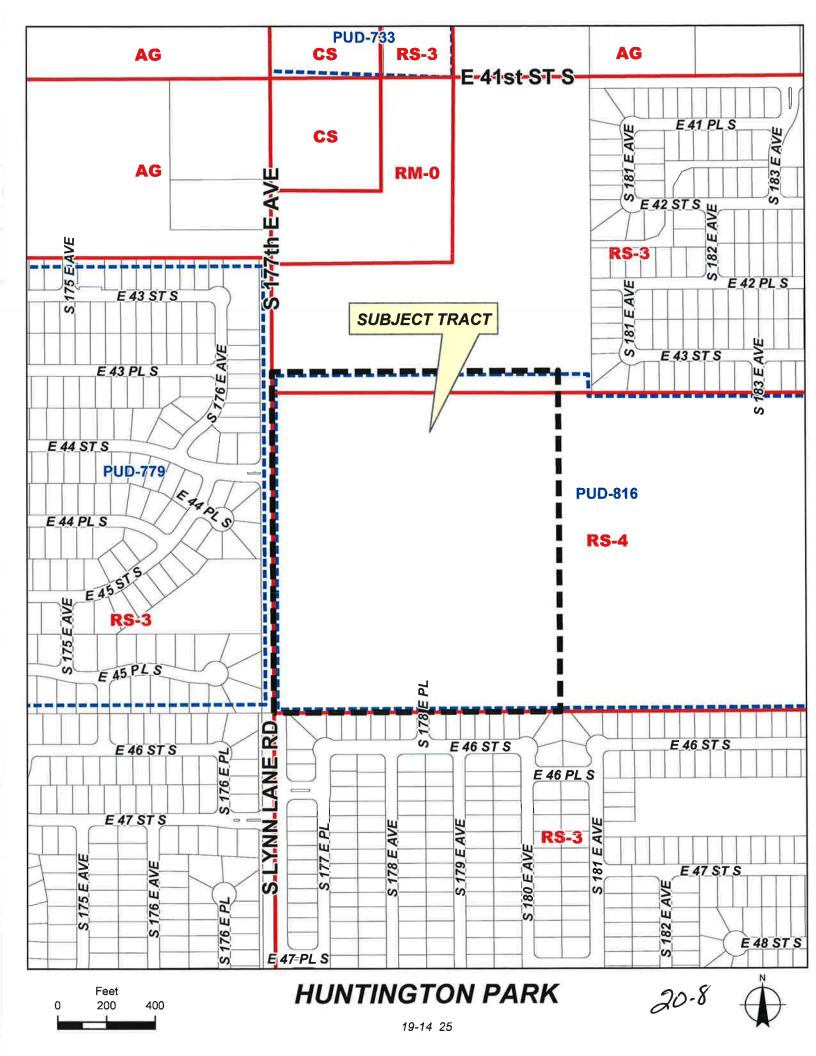




200 400

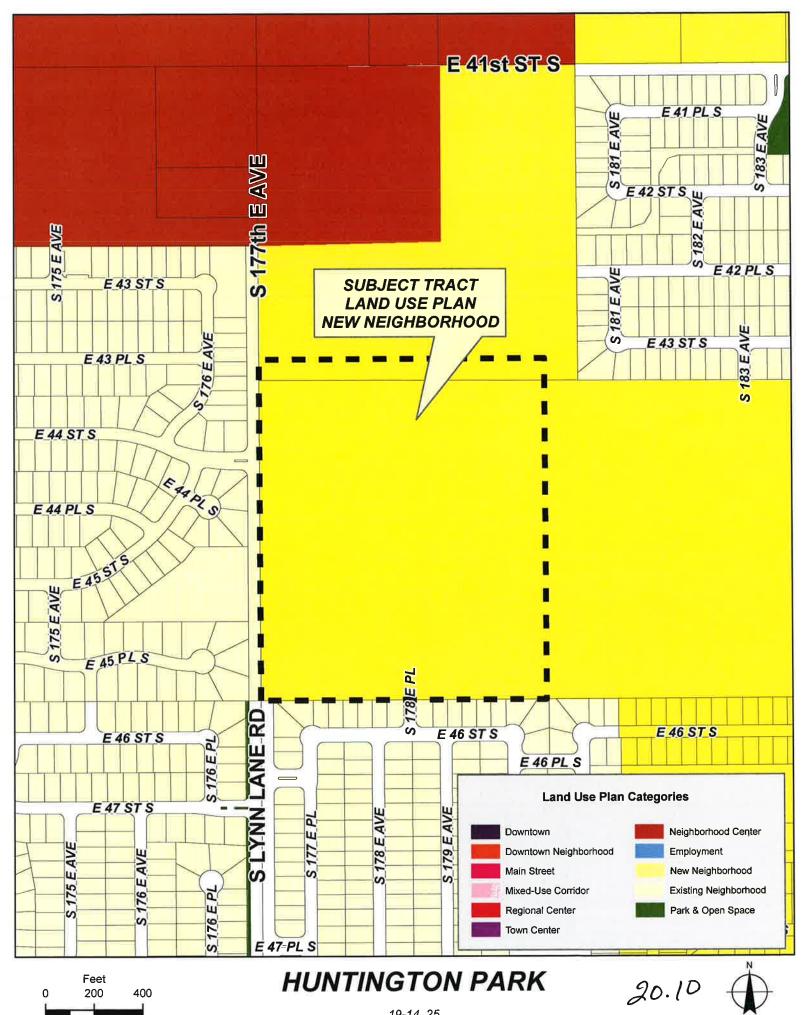














<u>Case</u>: Cosmopolitan Apartments Preliminary Plat

Hearing Date: November 18, 2015

Case Report Prepared by:

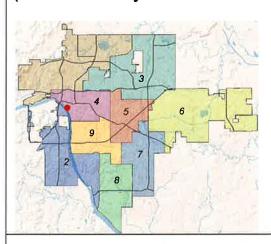
Diane Fernandez

Owner and Applicant Information

Applicant: Mark Capron, Sisemore, Weisz and Associates

Owner: Bomasada, Cosmopolitan Tulsa, LLC

<u>Location Map:</u> (shown with City Council Districts)



Applicant Proposal:

Tract Size: 2.8 acres

Location: Southwest corner of West 17th Street South and South Denver Avenue

Zoning: Planned Unit Development 330 A

<u>Staff Recommendation:</u> Staff recommends Approval.

City Council District: 4

Councilor Name: Blake Ewing

County Commission District: 2

Commissioner Name: Karen Keith

EXHIBITS:

IINCOG Aerials INCOG Case Map Subdivision Map Growth and Stability Map Land Use Map

PRELIMINARY SUBDIVISION PLAT

Cosmopolitan Apartments - (CD 4)

Southwest corner of West 17th Street South and South Denver Avenue

The plat consists of 1 Lots, 1 Block, on 2.8 acres.

The following issues were discussed November 5, 2015, at the Technical Advisory Committee (TAC) meeting:

- 1. Zoning: The property is zoned PUD 330 A.
- 2. Streets: Show right of way along Riverside Drive and provide reference such as plat number or book/page number. Total right of way dedication along Denver must be 10 feet. Plat needs additional 5 foot of right of way dedication for right turn lane. (Consulting Engineer felt this was not what had been previously discussed at prior meetings so this would be discussed further.) Use standard language for right of way dedication in covenants. Remove reference to 89th East Avenue and 4th Place. Five foot sidewalks required along all streets.
- 3. Sewer: No comment.
- **4. Water:** Show the dedicated right of way width and existing utility easement along South Riverside Drive.
- **5. Storm Drainage:** Plans are to be submitted and approved through the IDP process. Proposed final storm sewer design will need to conform with City of Tulsa easement requirements.
- 6. Utilities: Telephone, Electric, Gas, Cable, Pipeline, Others: Additional easements with wider widths may be needed. PSO underground lines need to run parallel to water lines. A notch in building will be needed for transformers for PSO.
- 7. Other: Fire: No comment.
- **8.** Other: GIS: Provide address for lot. Submit control data sheet. Label point of commencement and incorporate it in legal description. In the location map spell Stutzman plat correctly. An IDP plan is required for this project.

Staff recommends **APPROVAL** of the preliminary subdivision plat with the TAC recommendations and the special and standard conditions listed below.

Waivers of Subdivision Regulations:

1. None requested.

Special Conditions:

1. The concerns of the Development Services and Engineering staffs must be taken care of to their satisfaction.

Standard Conditions:

- Utility easements shall meet the approval of the utilities. Coordinate with Subsurface Committee if underground plant is planned. Show additional easements as required. Existing easements shall be tied to or related to property line and/or lot lines.
- Water and sanitary sewer plans shall be approved by the Public Works Department prior to release of final plat. (Include language for W/S facilities in covenants.)
- 3. Pavement or landscape repair within restricted water line, sewer line, or utility easements as a result of water or sewer line or other utility repairs due to breaks and failures shall be borne by the owner(s) of the lot(s).
- 4. Any request for creation of a Sewer Improvement District shall be submitted to the Public Works Department Engineer prior to release of final plat.
- 5. Paving and/or drainage plans (as required) shall be approved by the Public Works Department.
- 6. Any request for a Privately Financed Public Improvement (PFPI) shall be submitted to the Public Works Department.
- 7. A topography map shall be submitted for review by TAC (Subdivision Regulations). (Submit with drainage plans as directed.)
- 8. Street names shall be approved by the Public Works Department and shown on plat.
- 9. All curve data, including corner radii, shall be shown on final plat as applicable.
- 10. Bearings, or true N/S, etc., shall be shown on perimeter of land being platted or other bearings as directed by the County Engineer.
- 11. All adjacent streets, intersections and/or widths thereof shall be shown on plat.
- 12. It is recommended that the developer coordinate with the Public Works Department during the early stages of street construction concerning the

- ordering, purchase and installation of street marker signs. (Advisory, not a condition for plat release.)
- 13. It is recommended that the applicant and/or his engineer or developer coordinate with the Tulsa City/County Health Department for solid waste disposal, particularly during the construction phase and/or clearing of the project. Burning of solid waste is prohibited.
- 14. The method of sewage disposal and plans therefor shall be approved by the City/County Health Department. [Percolation tests (if applicable) are required prior to preliminary approval of plat.]
- 15. The owner(s) shall provide the following information on sewage disposal system if it is to be privately operated on each lot: type, size and general location. (This information to be included in restrictive covenants on plat.)
- 16. The method of water supply and plans therefor shall be approved by the City/County Health Department.
- 17. All lots, streets, building lines, easements, etc., shall be completely dimensioned.
- 18. The key or location map shall be complete.
- 19. A Corporation Commission letter, Certificate of Non-Development, or other records as may be on file, shall be provided concerning any oil and/or gas wells before plat is released. (A building line shall be shown on plat on any wells not officially plugged. If plugged, provide plugging records.)
- 20. A "Letter of Assurance" regarding installation of improvements shall be provided prior to release of final plat. (Including documents required under 3.6.5 Subdivision Regulations.)
- 21. Applicant is advised of his responsibility to contact the U.S. Army Corps of Engineers regarding Section 404 of the Clean Waters Act.
- 22. All other Subdivision Regulations shall be met prior to release of final plat.
- 23. All PUD standards and conditions shall be included in the covenants of the plat and adequate mechanisms established to assure initial and continued compliance with the standards and conditions.
- 24. Private streets shall be built to City or County standards (depending upon the jurisdiction in which the plat is located) and inspected and accepted by same prior to issuance of any building permits in the subdivision.

Preliminary Plat

Cosmopolitan Apartments

A RESUBDIVISION OF PART OF BLOCK THIRTEEN (13) AND THE VACATED ALLEYWAY IN BLOCK 13, STONEBRAKER HEIGHTS ADDITION PART OF BLOCK THREE (8) OF REVISED PLAT OF BLOCK THREE (8), BUENA VISTA ADDITION, AND PART OF VACATED THI

P.U.D. NO. 330-A

Stonebraker





Subdivision Statistics:

BUSONALON CONTAINS ONE (1) LOT IN ONE (1) BLOCK BURGINGSON CONTAINS \$ 842 TOTAL ACRES (133,767 SF) NW BEING DEDICATED BY PLAT CONTAINS 6 DIS AGRES (CIVIL BY)

Legend: Legand:
UR = UTLTY PARENCHT
SIZE = STOOM SEVERE MARKENETY
SIZE = STOOM SEVERE MARKENETY
SEATT = SAMESTY
SAMEST

Note:

ADDRESSES SHOWN ON THIS PLAT WERE ACCURATE AT THE TIME THIS PLAT WAS FILED, ADDRESSES ARE SUBJECT TO CHANGE AND SHOULD NEVER BE RELIED ON IN FLACE OF LEGAL DESCRIPTION

38" IRON PINS TO BE SET AT ALL PROPERTY CORNERS UNLESS OTHERWISE NOTED

Basis of Bearing:

THE BEAFUNG BASE FOR THIS SURVEY IS GRUD BEAFUNGS SASED ON THE OKLAHOMA STATE PLANE COORDINATE SYSTEM (NORTH ZONE - NAD-65), WITH THE WEST LINE OF SECTION 12 AS NOTIOS2S*W.

Benchmark:

RR BPIKE IN POWER POLE LOCATED APPROXIMATELY 174.6 SAIT AND 16 NORTH OF THE MORTHWEST CORNER OF LOT 1, BLOCK 1, COSMUPOLITAN APARTMENTS.
NAVO 1886 DATUM .
ELEVATION-67078 F

Notice:

PURILANT TO BECTION 2.8.4 OF THE BUBDINGON REGULATIONS FOR THE TILES METHOD CHAPTER TO BECTION A PER ATT THE SUBDINGON REGULATION TO THE TILES METHOD CHAPTER TO THE TILES AND THE TILES

OTTY ENGINEERS ATTEST GITY GLERK CITY ATTOMACY

Bornasada Cosmopolitan Tulsa, L.L.C.

An Oldahoma Limited Liability Company 8980 Lakes at 610 Drive Houston TX, 77054 Phone: (713) 668-6886

Contact: John Holloway

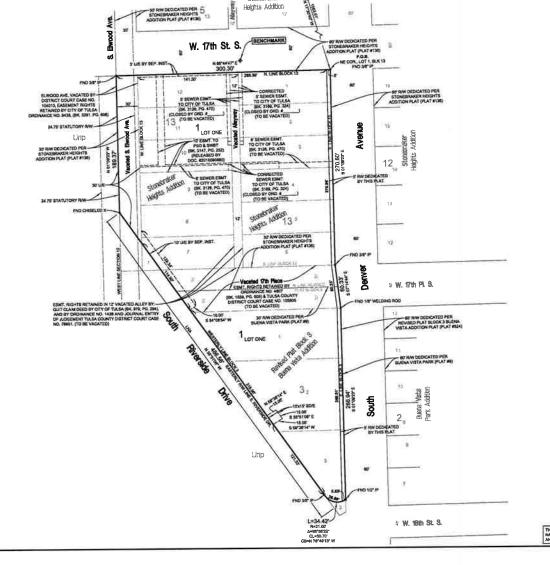
Engineer/Surveyor:

Sisemore Weisz & Associates, Inc.

Certificate of Authorization No. 2421 Exp. June 30, 2017 6111 E. 32nd Place

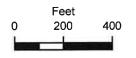
Tulse, Oklahoma 74135 Phone: (918) 655-3600

E-mail: gweisz@sw-assoc.com



Cosmopolitan Apartments THE DOCUMENT IS PRELIMINARY IN MATURE AND IS NOT A FIRM, EXCHED AND BEALED DOCUMENT.





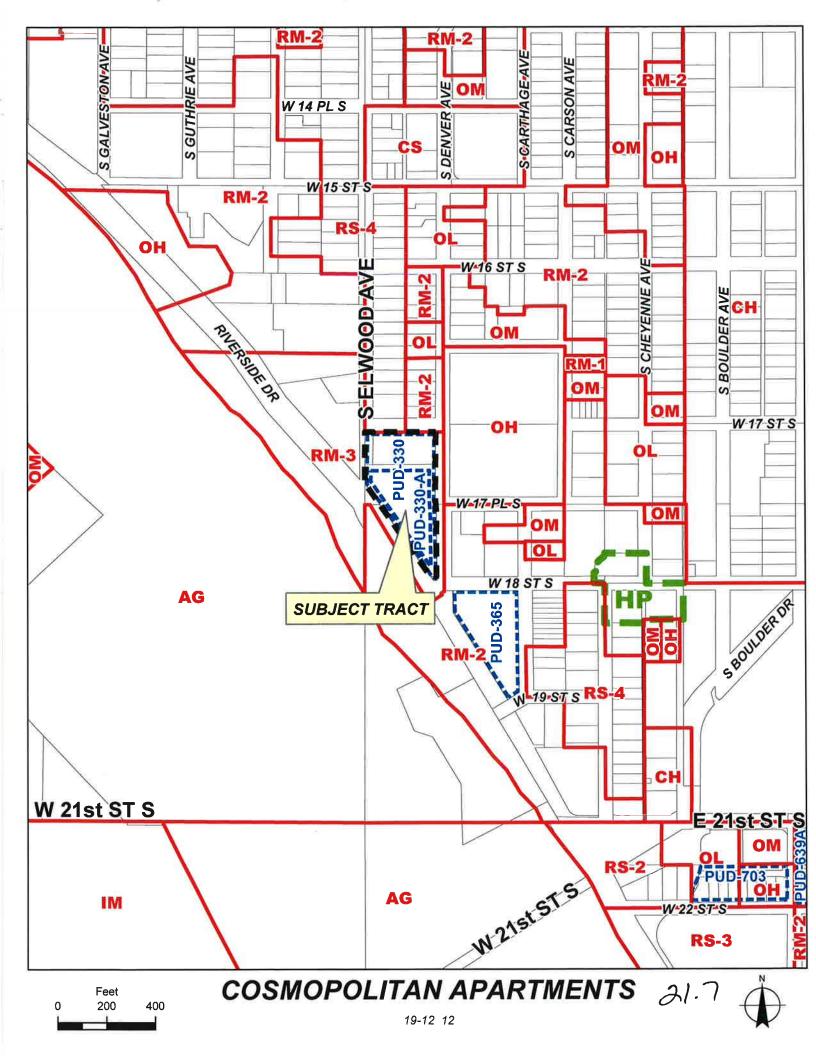


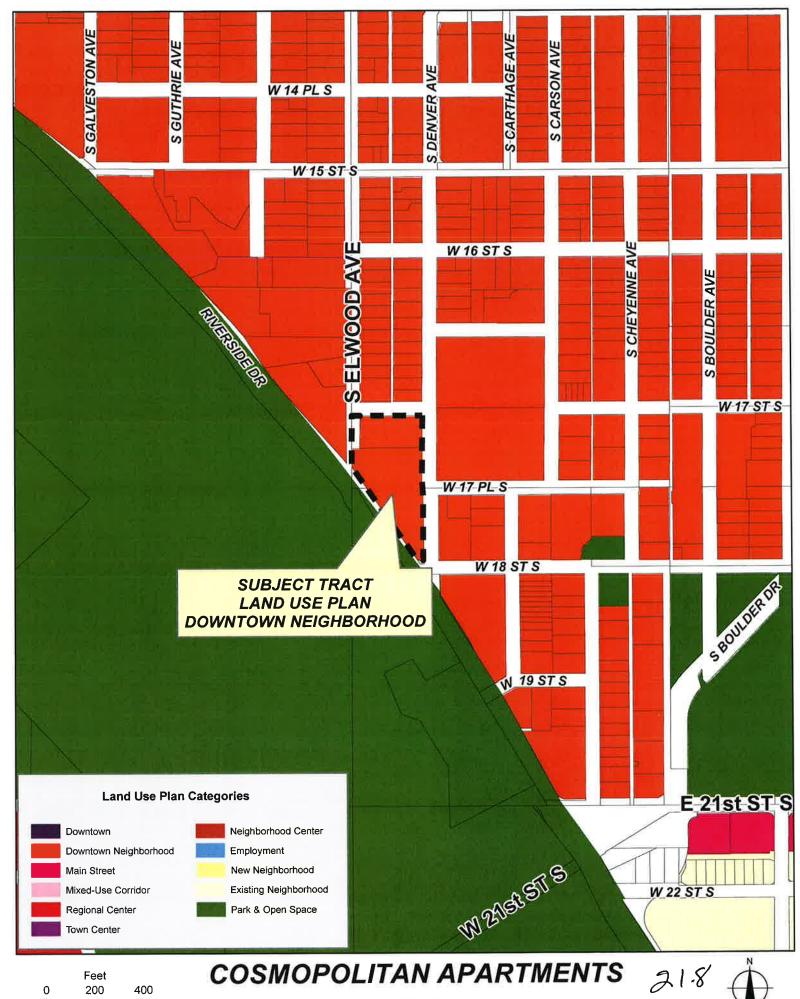
COSMOPOLITAN APARTMENTS

Note: Graphic overlays may not precisely align with physical features on the ground.

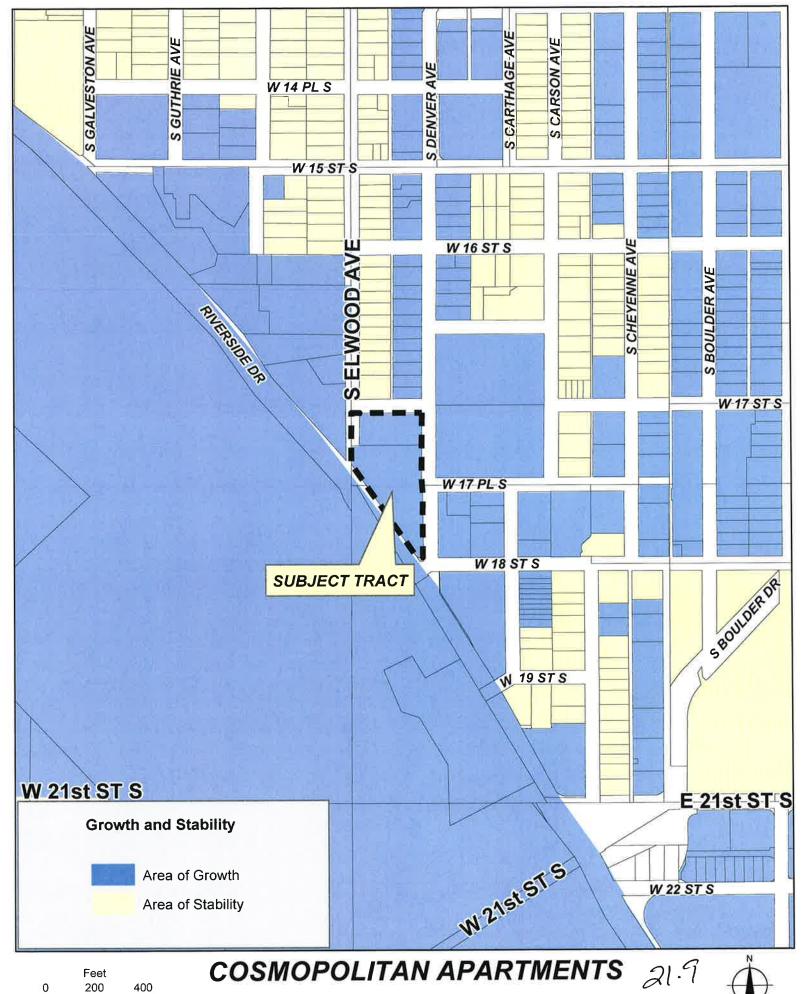
Aerial Photo Date: March 2014













*		-	=	
				25
				(2)



Case: Barnes Plop

Minor Subdivision Plat

Hearing Date: November 18, 2015

Case Report Prepared by:

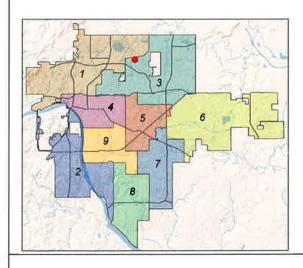
Diane Fernandez

Owner and Applicant Information:

Applicant: Mark Capron, Sisemore Weisz and Associates

Owner: Michael Barnes and Matilda Graham

<u>Location Map:</u> (shown with City Council Districts)



Applicant Proposal:

Tract Size: 15.7 acres

Location: West of the southwest corner of East 36th Street North and North Sheridan

Road

Zoning: IL (industrial light)

Staff Recommendation:

Staff recommends Approval.

City Council District: 3

Councilor Name: David Patrick

County Commission District: 1

Commissioner Name: John Smaligo

EXHIBITS:

INCOG Aerial INCOG Case Map Subdivision Map Growth and Stability Map Land Use Map

MINOR SUBDIVISION PLAT

Barnes Plop - (CD 3)

West of the southwest corner of East 36th Street North and North Sheridan Road

The plat consists of 1 Lot, 1 Block, on 15.7 acres.

The following issues were discussed November 5, 2015, at the Technical Advisory Committee (TAC) meeting:

- 1. Zoning: The property is zoned IL (industrial light),
- 2. Streets: Covenant Section I.J use standard sidewalk language. Remove reference to 89th East Avenue and 4th Place.
- 3. Sewer: No comment.
- 4. Water: No comment.
- 5. Storm Drainage: Plans are required to be submitted and approved through the IDP process.. A Storm Water Pollution Prevention Plan (SWP3) will be required, and must be prepared per OKR10, September 2012 Storm water detention pond may be required, for the proposed subdivision, and designed pursuant to City of Tulsa criteria and be contained in designated Reserve Area and identified as Storm Water Detention Pond Easement. The pond design may include Overland Drainage Easements required for Emergency Overflow Relief from the pond. Drainage plan shall identify and design for all offsite drainage that enters the proposed subdivision.
- 6. Utilities: Telephone, Electric, Gas, Cable, Pipeline, Others: AT&T may need additional easements.
- 7. Other: Fire: No comment.
- 8. Other: GIS: The subdivision data control sheet states the name of the subdivision as Barnes Warehouse. Graphically show all pins found or set with plat. In the location map spell out unplatted. Fix North Yale Avenue text. An IDP permit must be used for the plat. All legal concerns must be addressed.

Staff recommends **APPROVAL** of the minor subdivision plat with the TAC recommendations and the special and standard conditions listed below.

Waivers of Subdivision Regulations:

1. None requested.

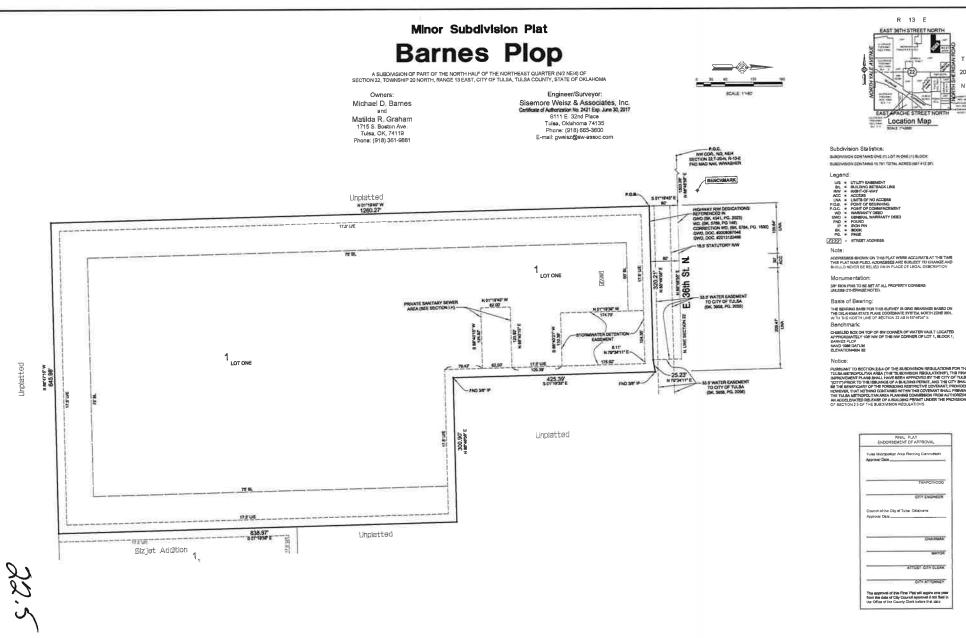
Special Conditions:

1. The concerns of the Development Services and Engineering Services staffs must be taken care of to their satisfaction.

Standard Conditions:

- Utility easements shall meet the approval of the utilities. Coordinate with Subsurface Committee if underground plant is planned. Show additional easements as required. Existing easements shall be tied to or related to property line and/or lot lines.
- Water and sanitary sewer plans shall be approved by the Public Works Department prior to release of final plat. (Include language for W/S facilities in covenants.)
- 3. Pavement or landscape repair within restricted water line, sewer line, or utility easements as a result of water or sewer line or other utility repairs due to breaks and failures shall be borne by the owner(s) of the lot(s).
- 4. Any request for creation of a Sewer Improvement District shall be submitted to the Public Works Department Engineer prior to release of final plat.
- 5. Paving and/or drainage plans (as required) shall be approved by the Public Works Department.
- 6. Any request for a Privately Financed Public Improvement (PFPI) shall be submitted to the Public Works Department.
- 7. A topography map shall be submitted for review by TAC (Subdivision Regulations). (Submit with drainage plans as directed.)
- 8. Street names shall be approved by the Public Works Department and shown on plat.
- 9. All curve data, including corner radii, shall be shown on final plat as applicable.
- 10. Bearings, or true N/S, etc., shall be shown on perimeter of land being platted or other bearings as directed by the County Engineer.
- 11. All adjacent streets, intersections and/or widths thereof shall be shown on plat.
- 12. It is recommended that the developer coordinate with the Public Works Department during the early stages of street construction concerning the

- ordering, purchase and installation of street marker signs. (Advisory, not a condition for plat release.)
- 13. It is recommended that the applicant and/or his engineer or developer coordinate with the Tulsa City/County Health Department for solid waste disposal, particularly during the construction phase and/or clearing of the project. Burning of solid waste is prohibited.
- 14. The method of sewage disposal and plans therefor shall be approved by the City/County Health Department. [Percolation tests (if applicable) are required prior to preliminary approval of plat.]
- 15. The owner(s) shall provide the following information on sewage disposal system if it is to be privately operated on each lot: type, size and general location. (This information to be included in restrictive covenants on plat.)
- 16. The method of water supply and plans therefor shall be approved by the City/County Health Department.
- 17. All lots, streets, building lines, easements, etc., shall be completely dimensioned.
- 18. The key or location map shall be complete.
- 19. A Corporation Commission letter, Certificate of Non-Development, or other records as may be on file, shall be provided concerning any oil and/or gas wells before plat is released. (A building line shall be shown on plat on any wells not officially plugged. If plugged, provide plugging records.)
- A "Letter of Assurance" regarding installation of improvements shall be provided prior to release of final plat. (Including documents required under 3.6.5 Subdivision Regulations.)
- 21. Applicant is advised of his responsibility to contact the U.S. Army Corps of Engineers regarding Section 404 of the Clean Waters Act.
- 22. All other Subdivision Regulations shall be met prior to release of final plat.
- 23. All PUD standards and conditions shall be included in the covenants of the plat and adequate mechanisms established to assure initial and continued compliance with the standards and conditions.
- 24. Private streets shall be built to City or County standards (depending upon the jurisdiction in which the plat is located) and inspected and accepted by same prior to issuance of any building permits in the subdivision.



Barnes Piop Dec 1 of 2 se 0 mars 23 2015

THIS DOCUMENT IS PRELIMINARY IN NATURE AND IS NOT A FINAL SIGNED AND SEALED DOCUMENT

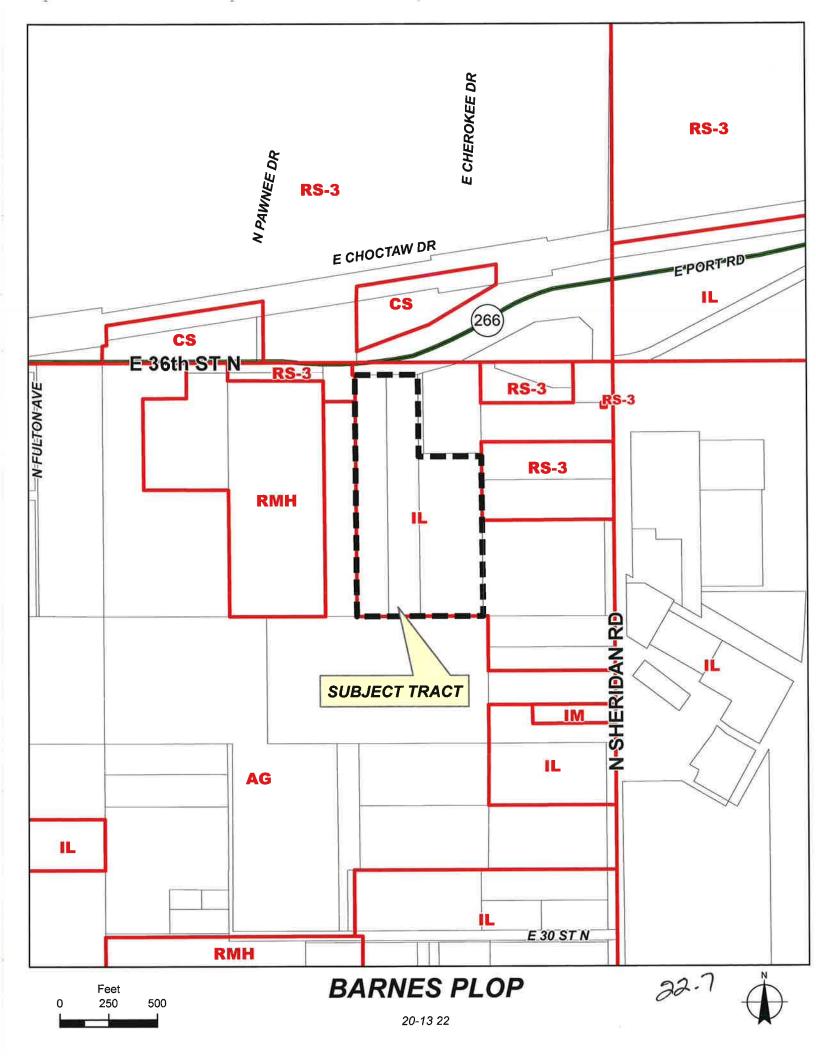


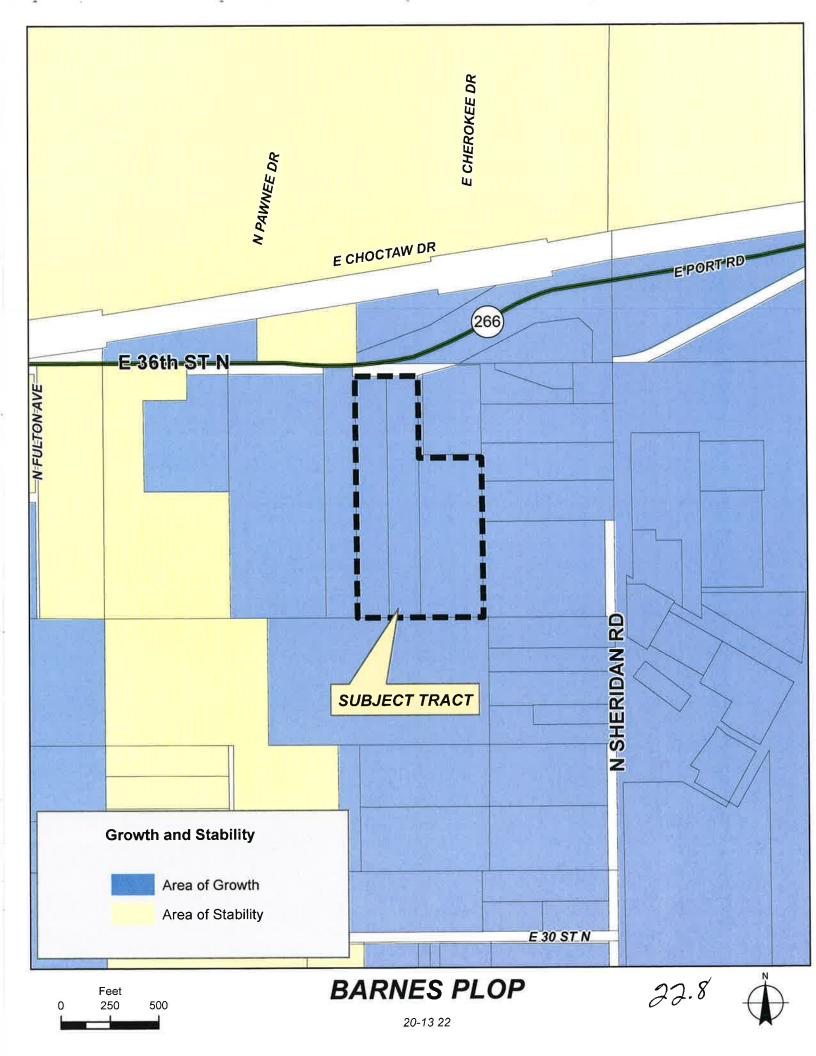


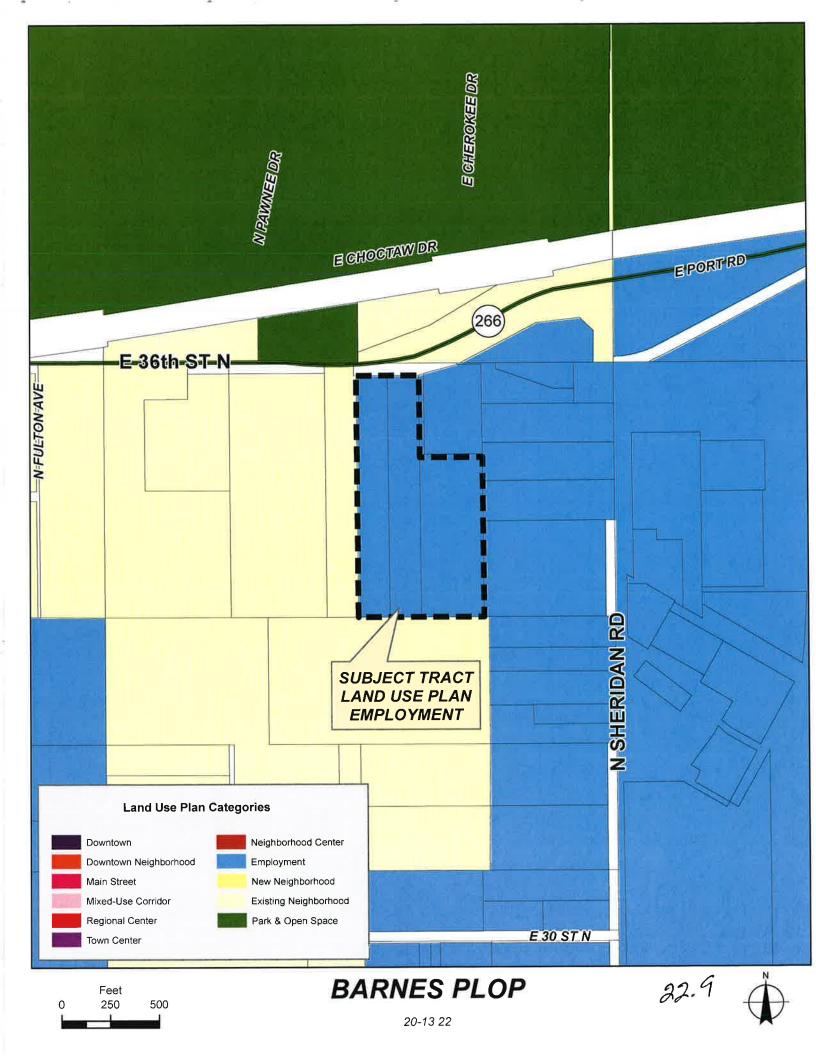


20-13 22

Aerial Photo Date: March 2014







		•	-		- T	
ļ						



Case Number: Z-7322

Hearing Date: November 18, 2015

Case Report Prepared by:

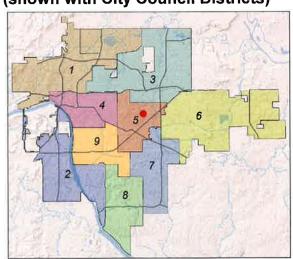
Jay Hoyt

Owner and Applicant Information:

Applicant: Lou Reynolds

Property Owner. RBC Exploration Company c/o Lou Reynolds

<u>Location Map:</u> (shown with City Council Districts)



Applicant Proposal:

Present Use: Vacant/Commercial

Proposed Use: Commercial Grocery

Concept summary: Rezone the OL portion of a property that is primarily CS to CS.

Tract Size: 1.79 + acres

Location: East of the southeast corner of E. 19th St.

S. and S. Memorial Dr.

Zoning:

Existing Zoning: OL

Proposed Zoning: CS

Comprehensive Plan:

Land Use Map: Neighborhood Center

Stability and Growth Map: Area of Growth

Staff Recommendation:

Staff recommends APPROVAL.

Staff Data:

TRS: 9312

CZM: 38

Atlas: 455

City Council District: 5

Councilor Name: Karen Gilbert

County Commission District: 2

Commissioner Name: Karen Keith

SECTION I: Z-7322

DEVELOPMENT CONCEPT:

The applicant is proposing to rezone a portion of a property that is currently in CS and OL zones to CS zone. This will place the entire property in the CS zone. Commercial Grocery is proposed for this location.

EXHIBITS:

INCOG Case map

INCOG Aerial (small scale)

INCOG Aerial (large scale)

Tulsa Comprehensive Plan Land Use Map

Tulsa Comprehensive Plan Areas of Stability and Growth Map

Applicant Exhibits:

Exhibit A - Legal Description

DETAILED STAFF RECOMMENDATION:

Z-7322 requesting CS as identified in the Tulsa Zoning Code is consistent with the vision identified in the Comprehensive Plan; and

CS zoning is harmonious with existing surrounding property; and

CS zoning is consistent with the expected future development pattern of the proximate properties; therefore

Staff recommends Approval of Z-7322 to rezone property from OL to CS.

SECTION II: Supporting Documentation

RELATIONSHIP TO THE COMPREHENSIVE PLAN:

<u>Staff Summary</u>: Z-7322 is included in Neighborhood Center and an Area of Growth. The rezoning request will complement the vision identified.

Land Use Vision:

Land Use Plan map designation: Neighborhood Center

Neighborhood Centers are small-scale, one to three story mixed-use areas intended to serve nearby neighborhoods with retail, dining, and services. They can include apartments, condominiums, and townhouses, with small lot single family homes at the edges. These are pedestrian-oriented places served by transit, and visitors who drive can park once and walk to number of destinations.

Areas of Stability and Growth designation: Area of Growth

The purpose of an Area of Growth is to direct the allocation of resources and channel growth to where it will be beneficial and can best improve access to jobs, housing, and services with fewer and shorter auto trips. Areas of Growth are parts of the city where general agreement exists that development or redevelopment is beneficial. As steps are taken to plan for, and, in some cases, develop or redevelop these areas, ensuring that existing residents will not be displaced is a high priority. A major goal is to increase economic activity in the area to benefit existing residents and businesses, and where necessary, provide the stimulus to redevelop.

Areas of Growth are found throughout Tulsa. These areas have many different characteristics but some of the more common traits are in close proximity to or abutting an arterial street, major employment and industrial areas, or areas of the city with an abundance of vacant land. Also, several of the Areas of Growth are in or near downtown. Areas of Growth provide Tulsa with the opportunity to focus growth in a way that benefits the City as a whole. Development in these areas will provide housing choice and excellent access to efficient forms of transportation including walking, biking, transit, and the automobile.

Transportation Vision:

Major Street and Highway Plan: East 19th Street South is not identified on the major street and highway plan. This parcel is currently zoned OL. The site is a surface parking lot for a vacant grocery store. It is anticipated that this will be integrated into the redevelopment of this property that abuts East 21st Street South and Sough Memorial Avenue which are both arterial streets.

Trail System Master Plan Considerations: The site is within one mile of Mingo Trail

Small Area Plan: None

Special District Considerations: None

Historic Preservation Overlay: None

DESCRIPTION OF EXISTING CONDITIONS:

Staff Summary: The site contains a currently vacant grocery store.

Environmental Considerations: None

Streets:

Exist. Access	MSHP Design	MSHP R/W	Exist. # Lanes
East 19 th Street	None	50 feet	2

Utilities:

The subject tract has municipal water and sewer available.

<u>Surrounding Properties</u>: The subject tract is abutted on the east by multifamily housing, zoned RM-0; on the north by multifamily housing, zoned RM-2; on the south by commercial development, zoned CS/OL; and on the west by a gas station and drive-in restaurant, zoned CS.

REVISED 11/12/2015

SECTION III: Relevant Zoning History

ZONING ORDINANCE: Ordinance number 11816 dated June 26, 1970, established zoning for the subject property.

Subject Property:

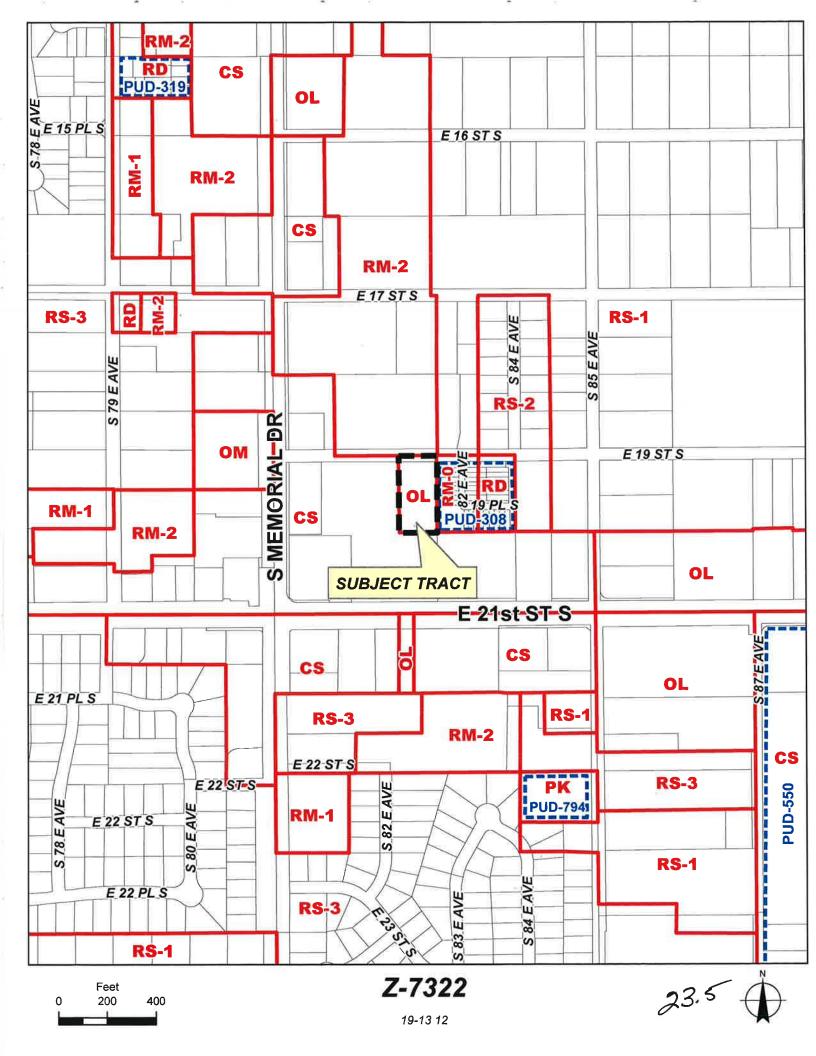
No relevant zoning history.

Surrounding Property:

<u>Z-6558 October 1996:</u> All concurred in approval a request to rezone a 1.35± acre tract of land, from OL to CS for parking for a grocery store, located east of the northeast corner of East 21st Street and South Memorial and abutting the subject property to the south.

<u>PUD-308 February 1983:</u> All concurred in approval of a proposed Planned Unit Development on a 2.38+ acre tract for townhouses on property located south of East 19th Street South and east of South Memorial Drive and abutting the subject property to the east.

11/18/2015 1:30 PM



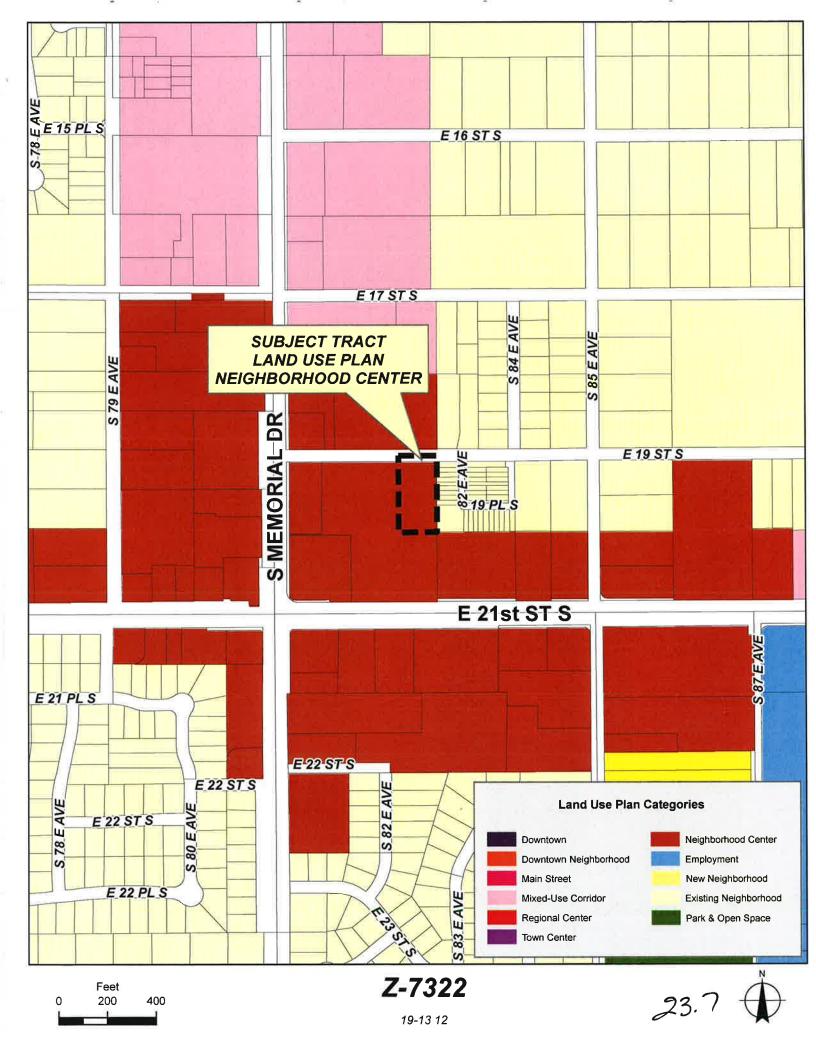


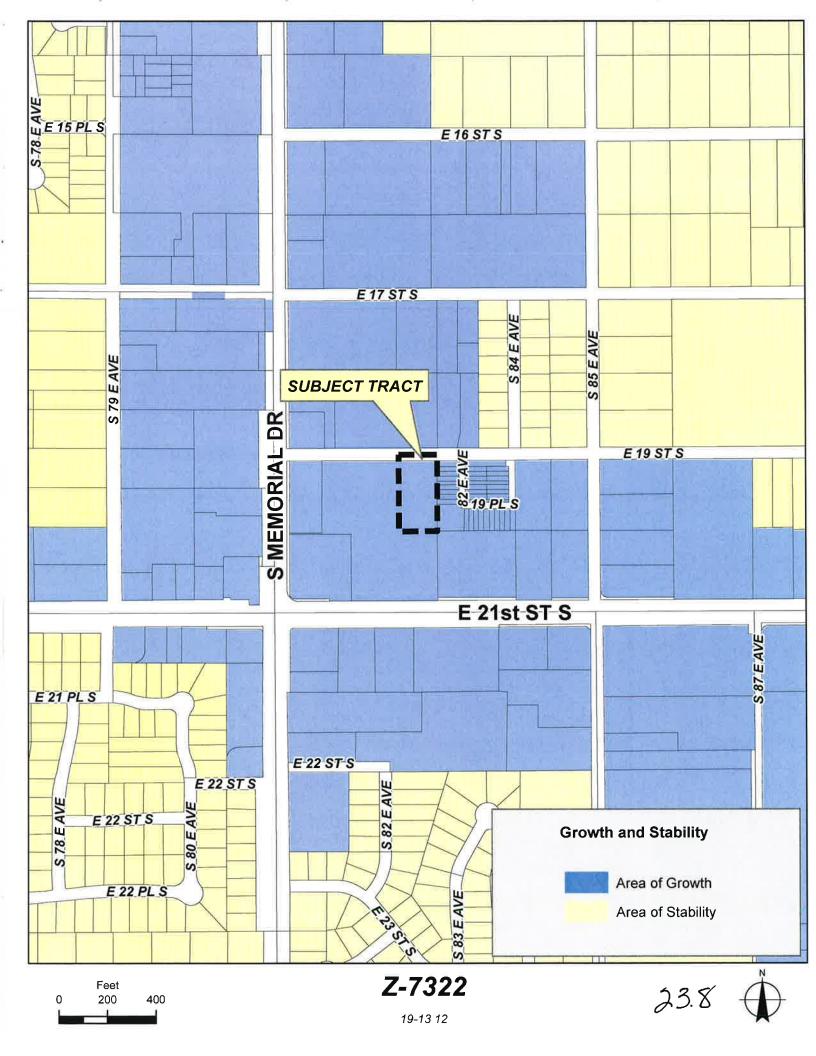
Z-7322

19-13 12

Aerial Photo Date: March 2014

Feet 50







Feet 0 200 400



Z-7322

19-13 12

Note: Graphic overlays may not precisely align with physical features on the ground.

Aerial Photo Date: March 2014 23.9



EXHIBIT "A"

LEGAL DESCRIPTION

An area that is part of Block Nine (9), O'CONNOR PARK, an Addition to the City of Tulsa, Tulsa County, State of Oklahoma, according to the Recorded Plat No. 1236 thereof, being more particularly described as follows:

Commencing at the Northwest corner of said Block 9; thence North 88°49'56" East along the Northerly line of said Block 9 for 462.50 feet to the point of beginning; thence North 88°49'56" East along Northerly line of said Block 9 for 160.00 feet to a point on the Easterly line of the West Half (W/2) of said Block 9; thence South 01°10'04" East along said Easterly line for 325.00 feet to a point; thence leaving said East line S88°49'56"W 160.00 feet to a point thence N01°10'04"W 325.00 feet to the point of beginning. Said description is intended to include the entire area of the current OL Zoning District inside of Block 9 of O'Connor Park a subdivision recorded as Plat Number 1236 in the Tulsa County Recorder of Deeds office as shown on the current zoning map for the City of Tulsa.



Case Number: Z-7323

Hearing Date: November 18, 2015

Case Report Prepared by:

Jay Hoyt

Owner and Applicant Information:

Applicant: Gary Hassenflu

Property Owner. YALE 31 CORPORATION/ HOUSTON BROWNING II & SUE ANN MOUNT

Location Map:

(shown with City Council Districts)



Applicant Proposal:

Present Use: Vacant

Proposed Use: Multifamily Residential

Concept summary: Rezone from RS-2/RD to RM-3 to permit multifamily housing.

to permit mathamily nodom

Tract Size: 2.04 + acres

Location: East of the northeast corner of S Yale

Ave. and E. 32nd St. S.

Zoning:

Existing Zoning: RS-2/RD

Proposed Zoning: RM-3

Comprehensive Plan:

Land Use Map: New Neighborhood

Stability and Growth Map: Area of Growth

Staff Recommendation:

Staff recommends APPROVAL.

Staff Data:

TRS: 9322

CZM: 48

Atlas: 182

City Council District: 5

Councilor Name: Karen Gilbert

County Commission District: 3

Commissioner Name: Ron Peters

SECTION I: Z-7323

DEVELOPMENT CONCEPT:

The applicant is proposing to rezone properties that are currently in RS-2 and RD zones to RM-3 zone. The intention is to construct multifamily housing on the subject properties. While the RM-3 zone does permit a higher density than the other RM zone, the setback requirements are greater, limiting the usable land area and preventing the multifamily development from being too large to be compatible with the surrounding area.

EXHIBITS:

INCOG Case map INCOG Aerial (small scale) INCOG Aerial (large scale)

Tulsa Comprehensive Plan Land Use Map
Tulsa Comprehensive Plan Areas of Stability and Growth Map
Applicant Exhibits:

Exhibit D - Legal Descriptions

DETAILED STAFF RECOMMENDATION:

Z-7323 requesting RM-3 as identified in the Tulsa Zoning Code is consistent with the vision identified in the Comprehensive Plan; and

RM-3 zoning is harmonious with existing surrounding property; and

RM-3 zoning is consistent with the expected future development pattern of the proximate properties; therefore

Staff recommends **Approval** of Z-7323 to rezone property from RS-2/RD to RM-3.

SECTION II: Supporting Documentation

RELATIONSHIP TO THE COMPREHENSIVE PLAN:

<u>Staff Summary</u>: Z-7323 is included in New Neighborhood and an Area of Growth. The rezoning request will complement the vision identified.

Land Use Vision:

Land Use Plan map designation: New Neighborhood

The New Neighborhood is intended for new communities developed on vacant land. These neighborhoods are comprised primarily of single-family homes on a range of lot sizes, but can include townhouses and low-rise apartments or condominiums. These areas should be designed to meet high standards of internal and external connectivity, and shall be paired with an existing or new Neighborhood or Town Center.

Areas of Stability and Growth designation: Area of Growth

The purpose of an Area of Growth is to direct the allocation of resources and channel growth to where it will be beneficial and can best improve access to jobs, housing, and services with fewer and shorter auto trips. Areas of Growth are parts of the city where general agreement exists that development or redevelopment is beneficial. As steps are taken to plan for, and, in some cases, develop or redevelop these areas, ensuring that existing residents will not be displaced is a high priority. A major goal is to increase economic activity in the area to benefit existing residents and businesses, and where necessary, provide the stimulus to redevelop.

Areas of Growth are found throughout Tulsa. These areas have many different characteristics but some of the more common traits are in close proximity to or abutting an arterial street, major employment and industrial areas, or areas of the city with an abundance of vacant land. Also, several of the Areas of Growth are in or near downtown. Areas of Growth provide Tulsa with the opportunity to focus growth in a way that benefits the City as a whole. Development in these areas will provide housing choice and excellent access to efficient forms of transportation including walking, biking, transit, and the automobile.

Transportation Vision:

Major Street and Highway Plan: None

Trail System Master Plan Considerations: None

Small Area Plan: None

Special District Considerations: None

Historic Preservation Overlay: None

DESCRIPTION OF EXISTING CONDITIONS:

<u>Staff Summary:</u> The subject properties are currently vacant land.

Environmental Considerations: None

Streets:

Exist. Access	MSHP Design	MSHP R/W	Exist. # Lanes
East 32 nd Street South	None	50 feet	2

Utilities:

The subject tract has municipal water and sewer available.

<u>Surrounding Properties</u>: The subject tract is abutted on the east by a single-family housing, zoned RS-2; on the north by the Broken Arrow Expressway, zoned RS-2; on the south by Duplex and Single-family housing, zoned RD and RS-2; and on the west by a shopping center and restaurants, zoned CS and CG.

SECTION III: Relevant Zoning History

ZONING ORDINANCE: Ordinance number 12404 dated February 22, 1972 (RD) and 11824 dated June 26, 1970 (RS-2), established zoning for the subject property.

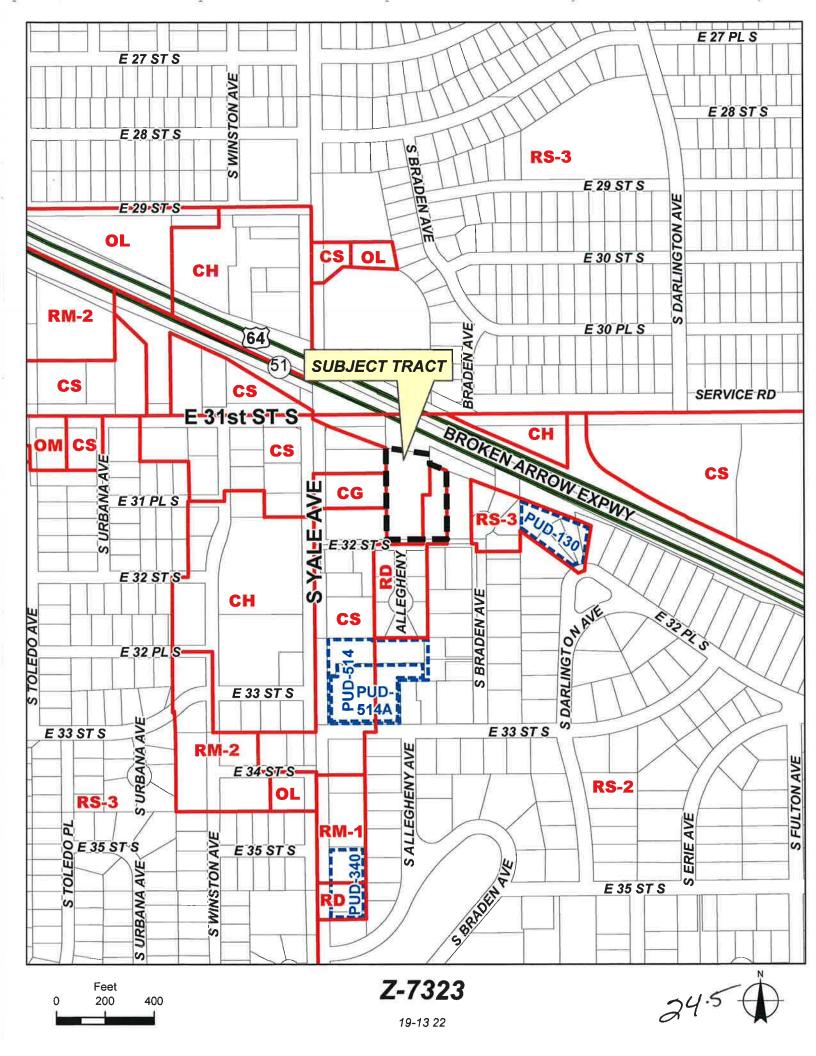
Subject Property:


<u>Z-4066 February 1972:</u> A request for rezoning a .59± acre tract of land from RS-2 to RM-1 on property located east of the northeast corner of E. 32nd St. and S. Yale Ave. and also a part of the subject property. Staff recommended RS-3, but TMAPC recommended approval of RM-1. The City Council approved RD.

Surrounding Property:

No relevant history.

11/18/2015 1:30 PM





200 400

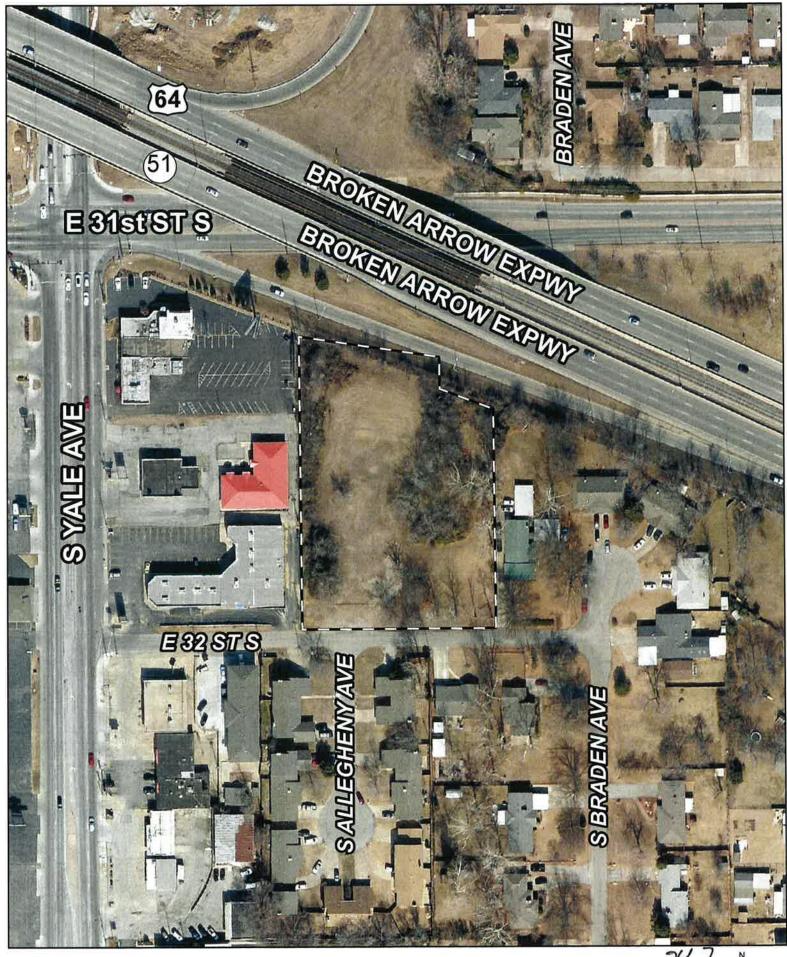


Z-7323

19-13 22

Aerial Photo Date: March 2014





Feet 0 62.5 125



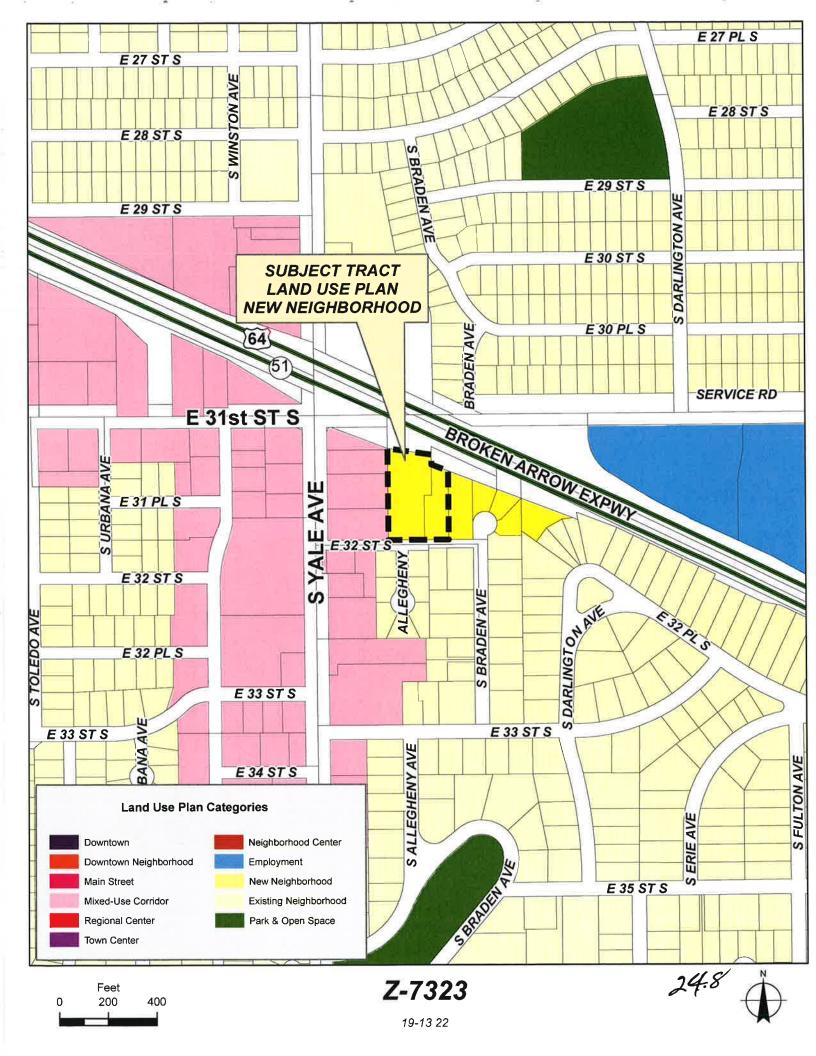
Z-7323

19-13 22

Note: Graphic overlays may not precisely align with physical features on the ground.

Aerial Photo Date: March 2014





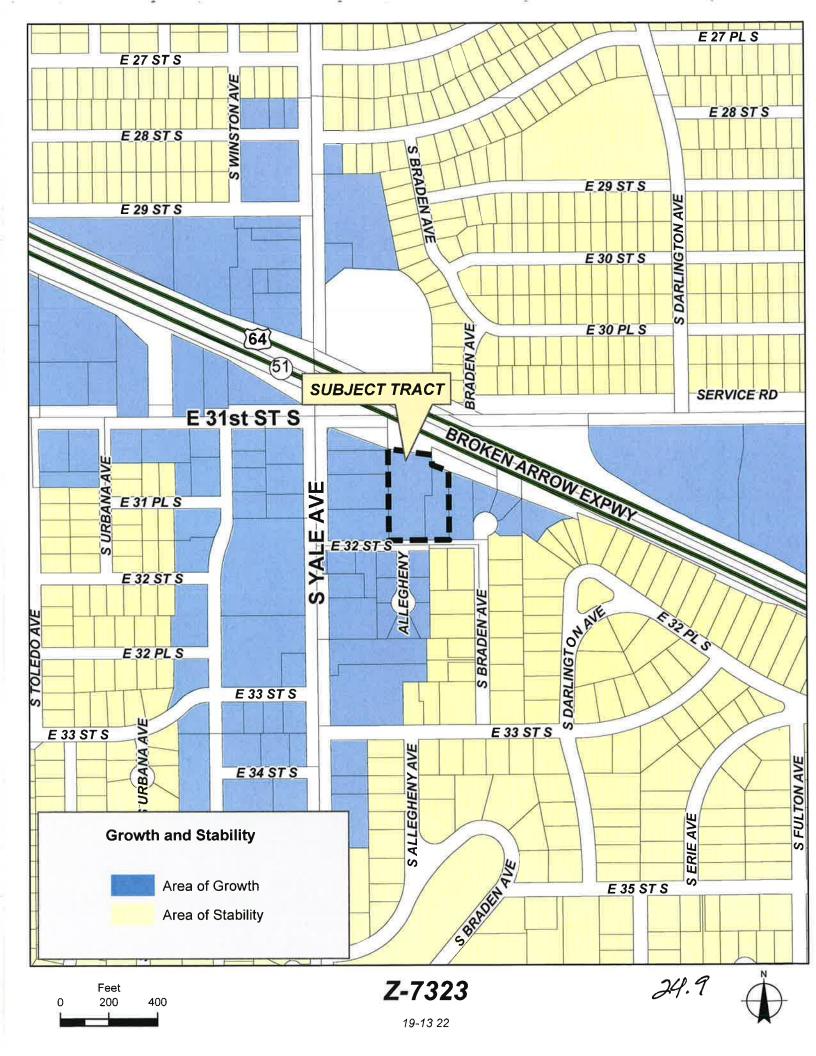


EXHIBIT D

LEGAL DESCRIPTION

Subdivision: TWIN ACRES ADDN

Legal: LT 1 LESS BEG NW COR TH SE 76.18 S 70.5 NW 70.4 N 75 TO BEG FOR HWY BLK 1

Section: 22 Township: 19 Range: 13

Buyer	Seller
Buyer	Selici

EXHIBIT D

LEGAL DESCRIPTION

Subdivision: UNPLATTED

BEG 300E & 50S NWC NW TH S470 E450 N TO SL RR R/W TH NW ALG R/W POB LESS BG 750E & 520S NWC NW TH W300 N 183.8 E31 N202.8 TO SL RR R/W TH SE297 S260 POB & LESS BEG 300E & 50S NWC NW TH S89.2 SE183.3 N75.1 NW187.9 POB SEC 22 19 13 1.308ACS

Section: 22 Township: 19 Range: 13

Buyer	Seller

Huntsinger, Barbara

From:

t3d2p1 [t3d2p1@gmail.com]

Sent:

Wednesday, November 11, 2015 5:07 PM

To:

esubmit

Subject:

Proposed zoning change case # z-7323

I am a property owner at 3220 south Braden in Highland Park.

We recently received a proposal for zoning change (case # Z-7323) to build a residential multifamily high density apartment complex in our neighborhood.

This email is to strongly oppose this zoning change. This is a quiet residential neighborhood with little crime. This apartment complex would greatly threaten this environment not to mention what it would do to property values.

Sincerely, Tharen D. Payne

Sent from my Verizon Wireless 4G LTE smartphone

Huntsinger, Barbara

From:

karri hartman [karri.hartman@gmail.com]

Sent:

Wednesday, November 11, 2015 4:04 PM

To:

esubmit

Subject:

case Z-7323

I live in the neighborhood of the lot @ 3211 S. Braden / case Z-7323.

I would like to state that I am against any kind of multiple/apartment living going into our neighborhood per the following:

We are a small neighborhood of approximately 120 houses and already experience heavy traffic on Yale and with the 3 schools on Hudson.

During school hours we are used as a cut thru on both 36th street and Hudson.

We should see another increase in our traffic count with the expansion of The Little Light House.

As far as it being a possibility of low income housing, there are several complexes directly west of Yale that impact us along with complexes east of us, the Normandy complex and another complex adjacent to them. I think that should be enough for this area.

Please consider the impact that this structure will make on our neighborhood.

Thank you, Karri Hartman 3217 S. Fulton Ave 918-810-0177

Huntsinger, Barbara

From:

Lorri Kline [LKline@petroflowenergy.com]

Sent:

Wednesday, November 11, 2015 10:40 AM

To:

esubmit

Subject:

RE: Case #Z-7323

I greatly object to the proposed rezoning (Case #Z-7323). My husband and I plan to attend the hearing on 11/18/2015 to voice our many concerns and objections.

Lorri L. Kline **Production & Operations Equal Energy/Petroflow Energy**

15 West 6th Street, Suite 1200 Tulsa, Oklahoma 74119 Direct Line: 918-619-6954 Main Ph: 918-592-1010

Main Fax: 918-592-1030 Cell Ph: 405-240-7793 Ikline@petroflowenergy.com





This email and any files transmitted with it are confidential and intended solely for the use of the individual or entity to whom they are addressed. If you are not the intended recipient you are notified that disclosing, copying, distributing or taking any action in reliance on the contents of this information is strictly prohibited.



Case Number: PUD-437-A

Hearing Date: November 18, 2015

Case Report Prepared by:

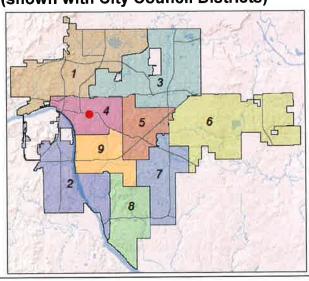
Dwayne Wilkerson

Owner and Applicant Information:

Applicant: Donn E.Fizer

Property Owner. Multiple owners

<u>Location Map:</u> (shown with City Council Districts)



Applicant Proposal:

Present Use: Retail and office

Proposed Use: CVS Pharmacy

Concept summary: Modify boundary for development Area A and B. Establish new uses and modify bulk and area requirements for each development area.

Tract Size: 1.39 <u>+</u> acres 60,374.41 <u>+</u> sq. ft

Location: Northeast corner of E. 15th St. and S.

Utica Ave.

<u>Zoning:</u>

Existing Zoning: PK/ OL/ CS/ CH/ PUD-437

Proposed Zoning: PK/ OL/ CS/ CH/ PUD-437-A

Comprehensive Plan:

Land Use Map: Mixed-Use Corridor

Stability and Growth Map: Area of Growth

Staff Recommendation:

Staff recommends approval of the project as defined in section II of the following staff report.

The detailed site plan included in the application for the CVS pharmacy is not consistent with the Midtown Corridor Small Area Plan. The provisions of the PUD and the site plan do not match. The PUD standards are consistent with the Utica Midtown Corridor Small Area Plan.

Staff Data:

TRS: 9307

CZM: 37

Atlas: 13

City Council District: 4

Councilor Name: Blake Ewing

County Commission District: 2

Commissioner Name: Karen Keith

SECTION I: PUD-437-A

DEVELOPMENT CONCEPT:

APPLICANTS DEVELOPMENT CONCEPT:

CVS/pharmacy has been serving the Tulsa community for many years. The corner of 15th St. & Utica Ave. is an ideal location for a new pharmacy. The proximity of the surrounding medical facilities and residential uses create a need for a convenient pharmacy option. This facility will provide pharmaceutical and retail sales along with minute clinic medical care.

The proposed pharmacy will occupy an approximately 1.01 acre site (48,335 SF) in size. This building will replace an existing medical office, gas station, and commercial office space. The approximately 15,000 SF building will consist of a main first floor with a mezzanine.

A streetscape will be provided along Utica Ave. with raised landscaped planters, wide sidewalks, and bus shelter. This streetscape will provide a pedestrian friendly environment. The building elevation along Utica provides transparency with the use of large windows and offers pedestrians a softly lit walkway with wall mounted lighting.

These amenities along with additional landscaping along 15th St. will bring this corner of the intersection into conformance with the City of Tulsa Comprehensive plan, Utica Midtown Corridor Plan, and the character of the neighborhood. 55 parking spaces are provided for customer convenience.

This is less than city code requires but is within the range of necessary spaces to ensure a successful business. The building exterior will be masonry with large windows along Utica and a main entry on the south face to provide convenient access to both pedestrian and automobile traffic.

This site has a mix of zonings with a portion being a part of PUD-437. Due to the mixed zoning, lot size, and existing PUD restrictions a Major Amendment to the existing PUD is required. The major amendment will allow the construction of a CVS/pharmacy while improving the intersection aesthetically and providing a more pedestrian friendly environment. This development is compatible with the surrounding neighborhood in both style and use.

ADDITIONAL STAFF CONCEPT STATEMENT:

PUD 437 also includes property north of East 14th Place. The PUD north of 14th is owned separately but the development standards north of East 14th Place benefit the property on the south side of the street. Staff has received authorization to proceed with this amendment including property north of East 14th Place. The primary purpose of the amended PUD north of 14th is to separate the development area matching ownerships, redefine allowable uses, and bulk and area requirements. All previous PUD standards remain except as noted below in the portion of Development Area A north of 14th Place.

EXHIBITS:

INCOG Case map
INCOG Aerial (small scale)
INCOG Aerial (large scale)
Tulsa Comprehensive Plan Land Use Map
Tulsa Comprehensive Plan Areas of Stability and Growth Map

Applicant Exhibits:

Development Area Map
Conceptual Site Plan
Landscape Plan
Building Elevations
Sign Plan
Lighting Plan
Dumpster Enclosure
Birds Eye Views (4 different views)

SECTION II PUD-437-A DEVELOPMENT STANDARDS:

DEVELOPMENT AREA A:

Principal and accessory uses as allowed by right within a CS zoning district. Principal and accessory uses as allowed by right within a PK zoning district

Gross Land Area: 0.20 acres +/- (As determined from GIS graphic data)

Summary of Underlying Zoning in gross land area:

CS zoned land area:

0.26 acres (Zoning Code maximum floor area ratio allowed: 0.5)

PK zoned land area:

0.09 acres (Zoning Code maximum floor area ratio allowed: na)

Maximum Floor Area Allowed in Development Area A:

5,660 square feet

Building Setbacks: (As measured from the major street and highway planned right-of-way edge)

Minimum setback from South Utica:

15 feet

Minimum setback from East 14th Place South

25 feet

Maximum building height:

50 feet

Parking Ratio Standards:

Minimum Parking Standards Medical office:

2.6 spaces per 1000 square feet

All other uses as allowed:

2.2 spaces per 1000 square feet excluding the first 2500 square

feet of floor area.

DEVELOPMENT AREA B:

Permitted Uses:

Principal and accessory uses as allowed by right within a CS zoning district, including drive-thru pharmacy service

Gross Land Area: 1.58 acres+/- (As determined from GIS graphic data)

Summary of Underlying Zoning in gross land area:

CS zoned land area:

1.15 acres (Zoning Code maximum floor area ratio allowed: 0.5)

PK zoned land area:

0.06 acres (Zoning Code maximum floor area ratio allowed: na)

OL zoned land area:

0.41 acres (Zoning Code maximum floor area ratio allowed: 0.30)

Maximum Floor Area Allowed in Development Area B:

30,000 square feet

Maximum Building Height: 3 stories

Building Setbacks: (As measured from the major street and highway planned right-of-way edge)

Minimum setback from east boundary of PUD:

25 feet

Minimum setback from south right-of-way line on East 14th Place South:

25 feet

Build-to-zone requirements:

From the east boundary of the South Utica right of way:

Minimum building setback:

10 feet

Maximum building setback:

25 feet

From the north boundary of the East 15th Street right-of-way:

Minimum building setback:

10 feet

Maximum building setback:

25 feet

Parking Ratio Standards:

Ratios as defined in the current Tulsa Zoning Code or as allowed by future Zoning Code updates.

Minimum landscaped open space will exceed 10% of net land area.

Architectural Standards:

The exterior veneer of the building shall be full masonry except where transparency is required and where doors are located.

West facing walls shall provide a minimum of 30% transparency on the ground floor elevation. Spandrel glass may be used in one third of the transparency requirement.

South facing walls shall provide a minimum of 30% transparency on the ground floor elevation. Spandrel glass may be used in one third of the transparency requirement.

SCREENING AND LANDSCAPED OPEN SPACE

A screening fence or wall shall be constructed and maintained along the east boundary of the Development Area B. The height of the screening fence shall not be less than 6 feet or greater than 8 feet. Within 25 feet of the planned right of way on the north and south of the wall may be eliminated or if installed shall not exceed 4 feet in height.

If wood fencing is installed a cap detail along the entire length of the fence is required. "Dog-ear" style fencing is not allowed. The fence or wall system shall be a double sided design that is visually the same for the residential and non residential side. 95.4

REVISED 11/12/2015

Landscape features similar to the Conceptual Landscape Plan included shall be installed and maintained along East 15th Street & South Utica to provide a pedestrian friendly path within the ROW.

Landscape areas in the street right-of-ways, to the extent permitted by the City of Tulsa, shall be grassed & landscaped with approved street trees and shrubs along South Utica, East 15th Street South and along East 14th Place south. A minimum of 7 street trees will be installed and maintained along South Utica similar to the concept shown. Large raised planters are shown along South Utica to avoid underground utilities however those planters may be eliminated if detailed site design allows alternative solutions. A minimum of 5 trees shall be placed along East 15th street.

In addition to the required landscaping as defined in the Tulsa Zoning Code a minimum 10 foot wide green space adjacent to South Utica, East 15th Street South and East 14th Place South, a landscape edge shall be provided. Within the 10 foot green space, shrubs with sufficient density and size will be installed and maintained to provide a 3' tall effective visual barrier along those rights of way after a 3 year growing cycle. A maximum of 5 feet of the 10 wide landscape edges may be placed in the street right of way.

The 10 foot landscape edge is not required if the building is located within 10 feet of the planned right of way.

The required landscaped open spaces may include parking islands, plazas and courtyards, but shall exclude walkways which solely provide minimum pedestrian circulation.

A detailed landscaping plan of required open spaces shall be provided as part of the normal PUD process.

Trash enclosures and dumpsters are prohibited within 75 feet of the east boundary of the PUD. Trash enclosures shall be masonry construction and be constructed of similar material as the principal structure. The minimum height of the enclosure shall not be less than 6 feet but must exceed the dumpster height. Doors constructed with a steel frame and a cover that blocks a minimum of 85% of the opening. Dumpster doors shall not be accessed from public right of way.

SIGN STANDARDS

One monument sign is allowed along East 15th Street South. The sign shall be limited to a maximum height of 8 feet with a maximum display surface area of 20 square feet for each side of the sign.

One monument sign is allowed along South Utica Avenue. The Utica monument sign shall be limited to a maximum height of 18 feet with a maximum display surface area of 70 square feet.

These signs will include architectural features to match the building elevations and create a more cohesive development.

Building mounted signs are prohibited on the east side of any building.

LIGHTING

The principal project lighting shall be provided per the approved lighting plan during the site plan process. This plan will include both pole and wall mounted lighting.

Pole mounted lighting shall not exceed 20 feet above the pavement surface and shall be pointed down and away from adjacent property lines.

Building mounted lighting shall be pointed down. Wall packs that direct lighting away from the building are prohibited.

DEVELOPMENT AREA REVISION

Lots south of 14th Place shall be further known as Area B. The portion of PUD-437 north of the south ROW line of 14th Place shall remain Area A. The proposed area A (all portion of the PUD-437 north of the south line of 14th) shall not be altered nor its uses changed by this development. Any future development of that area shall be independent of the development of Area B.

SUBDIVISION PLAT REQUIREMENTS

The lots south of 14th Pl. shall be re-platted. As part of the Plat process an additional 5' ROW dedication is required along 15th Street to meet City of Tulsa requirements to meet the major street and highway plan standards.

EXPECTED SCHEDULE OF DEVELOPMENT

The construction of the project should commence within 12 months from the date of approval. It will be completed within 12 months of the construction start date.

DETAILED STAFF RECOMMENDATION:

Anticipated uses and development standards outlined Section II are consistent with the Comprehensive Plan and the Utica Midtown Corridor Small Area Plan. The small area plan strongly supports mixed use buildings. This building is not a mixed use however it is part of a two larger mixed use corridors along East 15th Street and along South Utica Avenue and,

Mixed use buildings are the preferred use but building placement on the site as illustrated on the conceptual plan is the only item that is not consistent with the Utica Midtown Corridor Small Area Plan or the Tulsa Comprehensive Plan. The proposed building as shown on the conceptual illustrations is within the desired build-to zone along South Utica. The applicant has been reluctant from the beginning of the PUD process to move the building closer to East 15th street. Conceptual plans in the submittal packet are not consistent with the desired build-to-zone along East 15th Street South. The PUD as outlined in Section II requires a build-to-zone on this corner. The build to zone as defined is an important part of the vision recommended in the Plans for the area. The desired result for development at this location can be found on two other corners of the intersection where mixed use buildings with banks have been appropriately placed on the site. Placement of the building at the corner of South Utica at East 15th Street South within the build to zone established in the PUD will contribute to the urban framework of the area and,

The architectural standards and landscape standards outlined in the PUD are harmonious with the existing and expected development along South Utica and East 15th Street South and,

PUD 437-A is consistent with the PUD Chapter of the Tulsa Zoning Code therefore,

Staff recommends Approval of PUD-437-A as outlined in Section II above.

SECTION III: Supporting Documentation

RELATIONSHIP TO THE COMPREHENSIVE PLAN:

<u>Staff Summary</u>: The PUD as outlined in Section II is consistent with the Comprehensive Plan and the Utica Midtown Corridor Small Area Plan. The preferred building use at this intersection would be a mixed use building however the singular use and proposed architectural style are consistent with those plans.

Land Use Vision:

Land Use Plan map designation: Mixed-Use Corridor

A Mixed-Use Corridor is a plan category used in areas surrounding Tulsa's modern thoroughfares that pair high capacity transportation facilities with housing, commercial, and employment uses. The streets usually have four or more travel lanes, and sometimes additional lanes dedicated for transit and bicycle use. The pedestrian realm includes sidewalks separated from traffic by street trees, medians, and parallel parking strips. Pedestrian crossings are designed so they are highly visible and make use of the shortest path across a street. Buildings along Mixed-Use Corridors include windows and storefronts along the sidewalk, with automobile parking generally located on the side or behind. Off the main travel route, land uses include multifamily housing, small lot, and townhouse developments, which step down intensities to integrate with single family neighborhoods.

Areas of Stability and Growth designation: Area of Growth

The purpose of an Area of Growth is to direct the allocation of resources and channel growth to where it will be beneficial and can best improve access to jobs, housing, and services with fewer and shorter auto trips. Areas of Growth are parts of the city where general agreement exists that development or redevelopment is beneficial. As steps are taken to plan for, and, in some cases, develop or redevelop these areas, ensuring that existing residents will not be displaced is a high priority. A major goal is to increase economic activity in the area to benefit existing residents and businesses, and where necessary, provide the stimulus to redevelop.

Areas of Growth are found throughout Tulsa. These areas have many different characteristics but some of the more common traits are in close proximity to or abutting an arterial street, major employment and industrial areas, or areas of the city with an abundance of vacant land. Also, several of the Areas of Growth are in or near downtown. Areas of Growth provide Tulsa with the opportunity to focus growth in a way that benefits the City as a whole. Development in these areas will provide housing choice and excellent access to efficient forms of transportation including walking, biking, transit, and the automobile.

Transportation Vision:

Major Street and Highway Plan:

East 15th Street is an Urban Arterial and Main Street designation on the Major Street and highway plan. The main street vision can also be identified in the Comprehensive plan as follows:

Main Streets are Tulsa's classic linear centers. They are comprised of residential, commercial, and entertainment uses along a transit-rich street usually two to four lanes wide, and includes much lower intensity residential neighborhoods situated behind. Main Streets are pedestrian-

REVISED 11/12/2015

oriented places with generous sidewalks, storefronts on the ground floor of buildings, and street trees and other amenities. Visitors from outside the surrounding neighborhoods can travel to Main Streets by bike, transit, or car. Parking is provided on street, small private off street lots, or in shared lots or structures.

South Utica Avenue is an Urban Arterial Multi Modal Corridor.

Multi-modal streets emphasize plenty of travel choices such as pedestrian, bicycle and transit use. Multimodal streets are located in high intensity mixed-use commercial, retail and residential areas with substantial pedestrian activity. These streets are attractive for pedestrians and bicyclists because of landscaped medians and tree lawns. Multi-modal streets can have on-street parking and wide sidewalks depending on the type and intensity of adjacent commercial land uses. Transit dedicated lanes, bicycle lanes, landscaping and sidewalk width are higher priorities than the number of travel lanes on this type of street. To complete the street, frontages are required that address the street and provide comfortable and safe refuge for pedestrians while accommodating vehicles with efficient circulation and consolidated-shared parking.

Streets on the Transportation Vision that indicate a transit improvement should use the multi-modal street cross sections and priority elements during roadway planning and design.

Trail System Master Plan Considerations: None

Small Area Plan:

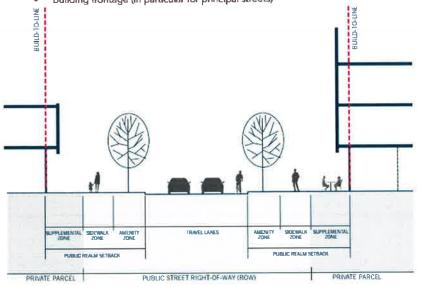
Utica Midtown Corridor Small Area Plan:

Many of the concepts that are defined in the Planned Unit development are reflected in the following exhibit taken from the Utica Corridor Small Area Plan. The build-to-zone provides flexibility beyond the build-to-line requirements noted in the exhibit below.

FIG. S-5.3. PUBLIC REALM DESIGN

The public realm is defined as all areas to which the public has open access including streets, pathways, parks, publicly accessible open spaces, and any public or civic building and facility. The following diagram illustrates elements that should be regulated (through zoning or other means) to achieve a unified public realm that is walkable.

- Number and width of travel lanes
- Location / width of parking lane (if applicable)
- Location / width of bike lane (if applicable)
- Dimension of public realm setback, including:
 - » Amenity zone (for trees, lighting, benches, trash receptacles, other)
 - » Clear sidewalk zone
 - » Supplemental zone (for planting or active uses such as outdoor seating)
- Location of building in relation to sidewalk at the street-level (build-to-line)
- Ground floor design, use and access (See Fig. S-5.4 "Active Ground Floor" on p.222)
- Building frontage (in particular for principal streets)





Adequate and secure pedestrian zones include clear pathways and landscape / amenity zones containing street trees, street lights and public furniture as buffers from adjacent auto traffic.

Building design can also supplement the experience by orienting the building to the street, providing adequate "storefront" glazing, and using awnings and other features to provide protection from the elements. A **build-to line** can be regulated through zoning to ensure that buildings facades are aligned along the sidewalk to create a consistent urban wall and streetscape.

Special District Considerations: None

Historic Preservation Overlay: None

DESCRIPTION OF EXISTING CONDITIONS:

<u>Staff Summary:</u> The site is currently occupied with three different buildings that will all be demolished to accommodate this proposed plan.

Environmental Considerations: None that would affect site development

Streets:

Exist. Access	MSHP Design	MSHP R/W	Exist. # Lanes
South Utica Avenue	Urban Arterial/Multi Modal	75 feet	5
East 15 th Street South	Urban Arterial/Main Street	75 feet	5
East 14 th Place South	None	50 feet	2

Utilities:

The subject tract has municipal water and sewer available.

<u>Surrounding Properties</u>: The subject tract is abutted on the east by single-family residences, zoned RS-3 and Offices, zoned OL; on the north by offices, zoned OL; on the south by and office building and bank, zoned CS/OL/PUD-708-A; and on the west by a gas station, zoned CH.

SECTION III: Relevant Zoning History

ZONING ORDINANCE: Ordinance number **17042** dated August 22, 1988 (PUD-437), **17010** dated July 12, 1988 (PK), **14605** dated November 16, 1979 (CS), **14251** dated September 14, 1978, **13949** dated October 11, 1977 (CS) and **11815** dated June 26, 1970, established zoning for the subject property.

Subject Property:

<u>Z-6193/PUD-437 August 1988:</u> All concurred in **approval** of a proposed Planned Unit Development a 1.35± acre tract of land for uses as permitted by right in an OL district excluding drive-in banks and funeral homes and allowing 2 stories on property located on the southeast corner of East 14th Place and South Utica Avenue and also known as the subject property.

Z-6195 July 1988: All concurred in **approval** of a request for rezoning a tract of land from RS-3 to PK on property located east of S. Utica at E. 14th Pl. north and south and a part of the subject property.

<u>Z-5290 October 1979:</u> All concurred in **approval** of a request for rezoning a tract of land from OL to CS to correct a mapping error, on property located north of the northeast corner of E. 15th St. and S. Utica Ave. and a part of the subject property.

<u>Z-5145 September 1978:</u> All concurred in **approval** of a request for rezoning a tract of land from OL to CS, on the south 25 ft. of tract, on property located on the southeast corner of E. 14th Pl. and S. Utica Ave. and a part of the subject property.

Z-5026 July 1977: All concurred in **approval** of a request for rezoning a tract of land from OL to CS on property located north of the northeast corner of E. 15th St. and S. Utica Ave. and a part of the subject property.

Surrounding Property:

<u>Z-7102 October 2008:</u> All concurred in **approval** of a request for rezoning a 2.7± acre tract of land from RM-2/ OL to OH, for offices, on property located on the southwest corner of the Broken Arrow Expressway and South Utica Avenue.

Z-6977/PUD-708-A July 2005: All concurred in approval of a proposed Major Amendment to a PUD on a 1.34± acre tract of land on property and to allow on property located on the southeast corner East 15th Street and South Utica Avenue. Staff and TMAPC recommended approval to remove HP zoning subject to the removal of the Victor access. The City Council motioned to retain the three lots in HP overlay zoning, and approve the curb-cut onto Victor but not allow to open until the scheduled improvements at 15th and Utica intersection are made; and to approve a landscaping addition to the project at the southeast corner of parking lot providing a buffer and transition into the remaining single-family residential uses to the south.

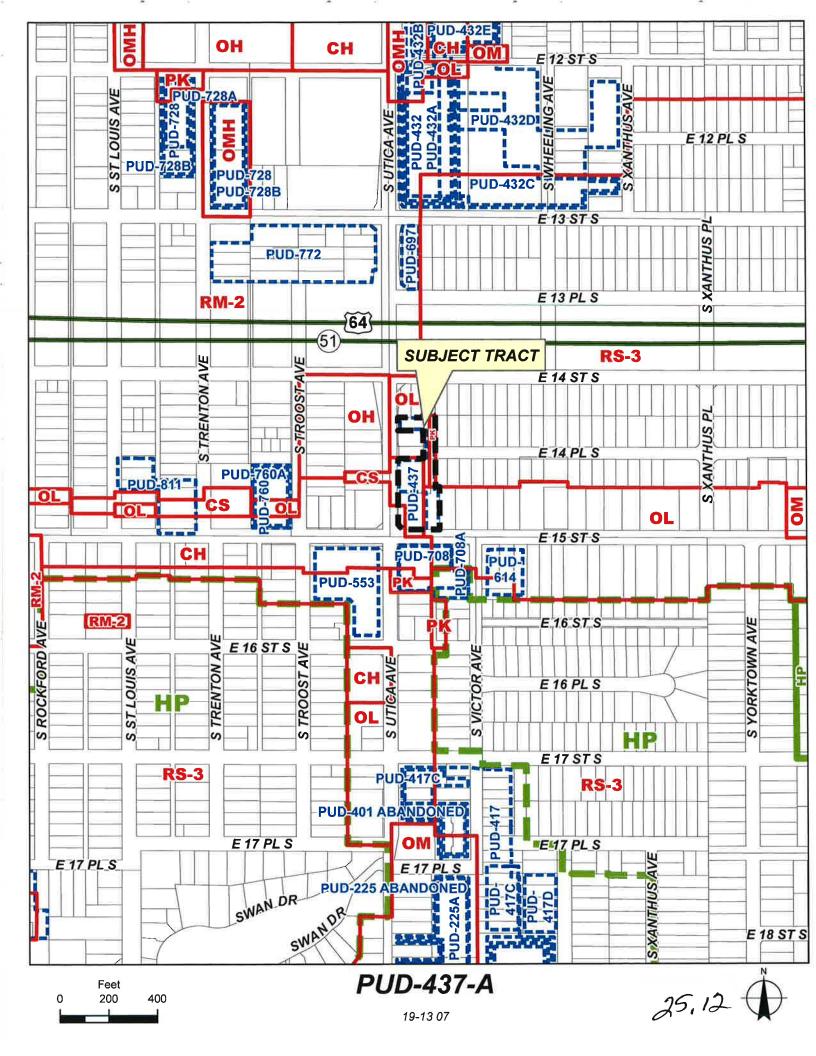
<u>PUD-708 August 2004:</u> All concurred in **approval** of a proposed Planned Unit Development on a 1.34± acre tract of land, to permit the consolidation of several parcels with various zoning, CH, OL, PK, RS-3 and HP to allow for a bank, including drive-thru facility, and office use subject to staff

recommendations and eliminating access to Victor Avenue, and to specific traffic flow requirements on property located on the southeast corner of East 15th Street South and South Utica Avenue.

<u>PUD-614 August 1999:</u> All concurred in **approval** of a proposed Planned Unit Development a 1.2± acre tract for a one-story medical office (KMO Cancer Care Facility) on property located on the southeast corner of East 15th Street and South Victor Avenue.

<u>PUD 553 April 1997:</u> All concurred in **approval** of a proposed Planned Unit Development on a 2.14± acre tract of land to permit a bank, including drive-in facility, and office use per conditions on property located on the southwest corner of East 15th Street and South Utica Avenue.

11/18/2015 1:30 PM





Feet 0 200 400



PUD-437-A

19-13 07

Note: Graphic overlays may not precisely align with physical features on the ground.


Aerial Photo Date: March 2014 25.



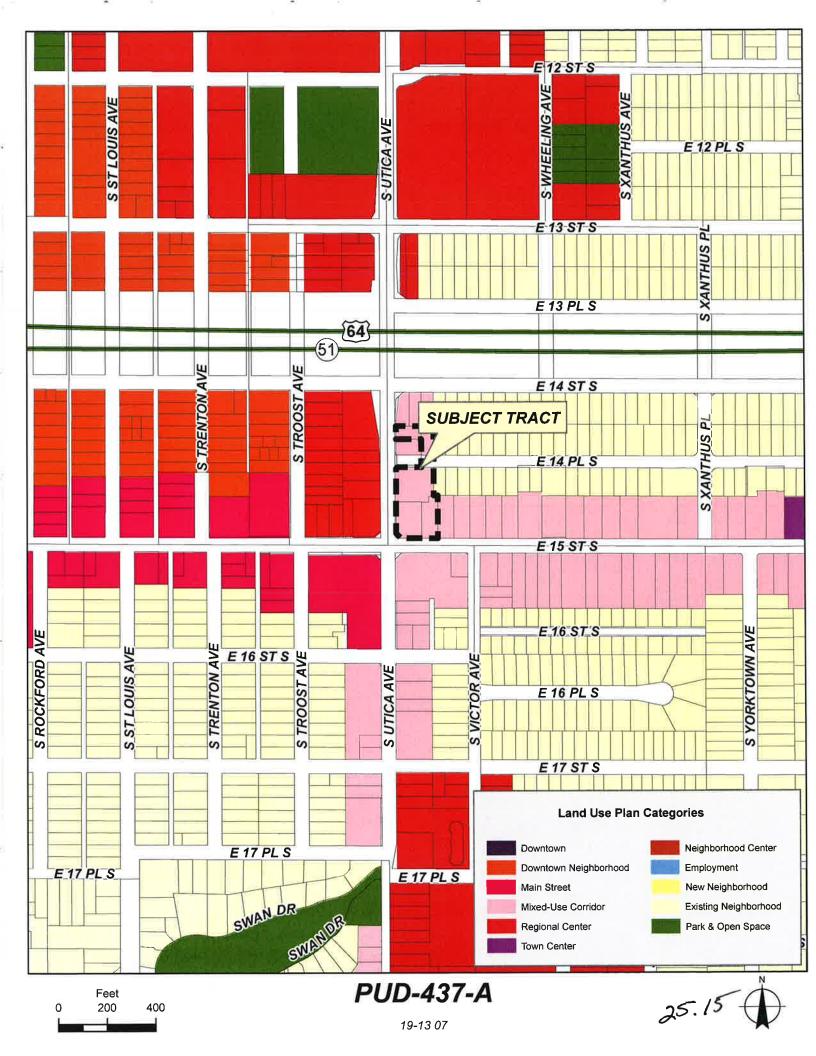
10-13 01

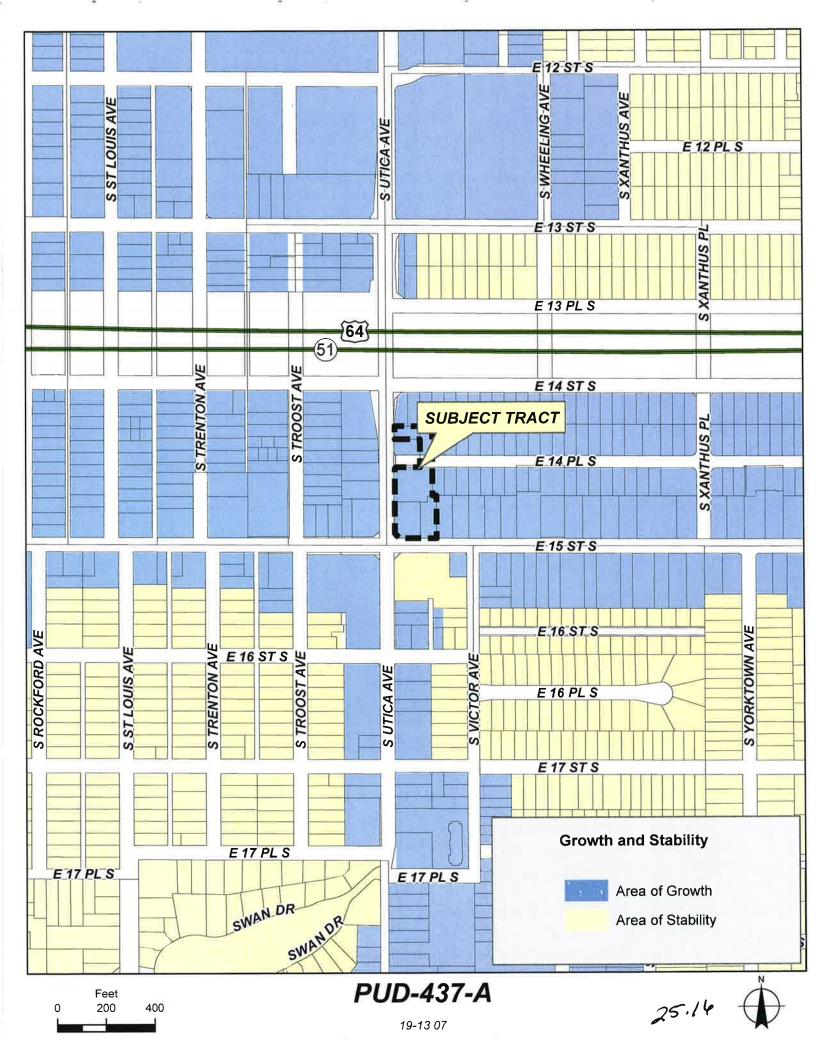
toejdu2 toerT

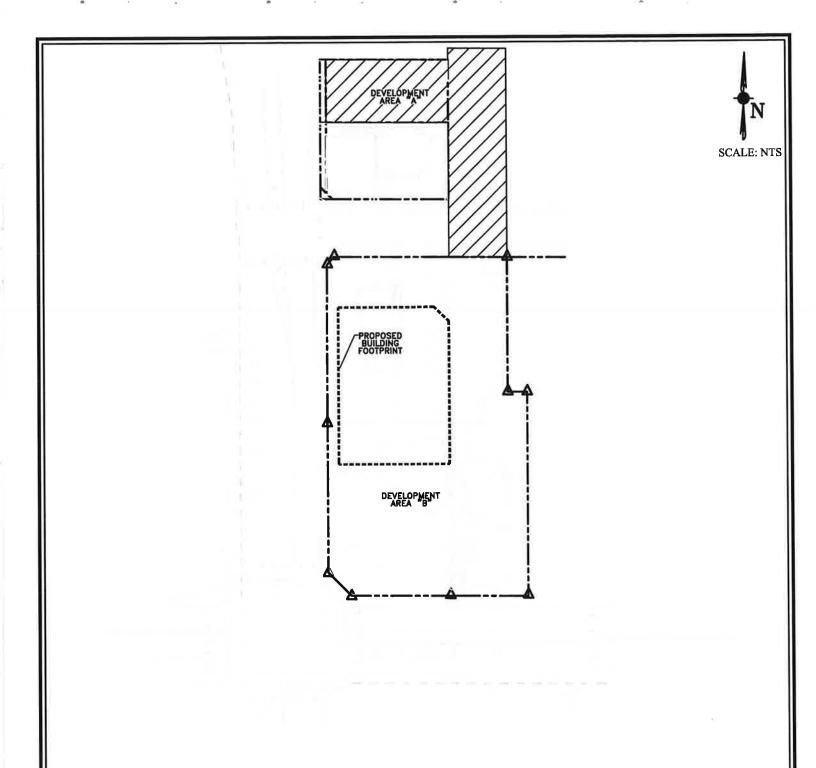










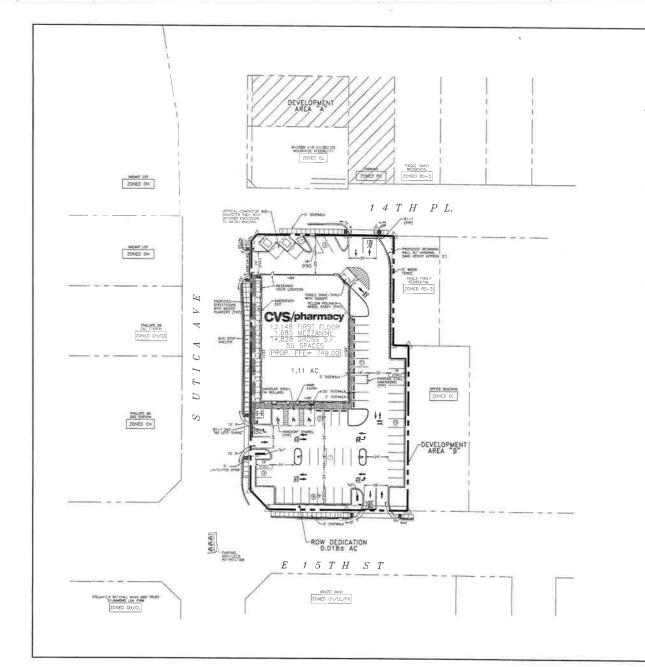


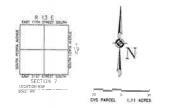


- DEVELOPMENT AREA "A"

NEC - 15TH & UTICA TULSA, OKLAHOMA

DEVELOPMENT AREAS OCTOBER 7, 2015





LEGEND

- PROPERTY LEV, LIMITS OF CONTROL OF CONTROL CAN THE CONTROL OF CONTROL CAN THE CAN THE CONTROL CAN THE CAN THE CONTROL CAN THE CAN TH

OCTAL SHE PLAN
PUD/CORRIDOR SHE PLAN NUMBER PUD-437
DEVELOPMENT AREA 0

PERSONAL COST AS PERSONAL OF PRO-431 AND DEPOSITION AND DESCRIPTION OF PERSONAL COSTS OF PERSONAL PROPERTY AND ASSOCIATED AND ASSOCIATED ASSOCI

MAXIMUM BEFORE HE SET THE BEFORE THE STORY MAX, MAY BE INCREASED TO 3 STORYES WITH HIMMUM THE SET THOM THE PROPERTY LYING BOST OF THE SET THOM THE PROPERTY LYING SOUTH OF LEXET 14TH PLACE SOUTH

MANUAL BUILDING STEEDINGS SECURED, SET FROM THE CONDUCTION OF USING MARK.

AT FROM THE CONDUCTION OF DOES THAT HE ARE

AT FROM THE CONDUCTION OF DOES THAT HE NORTH 117
RESOURCE PROCEDURE YEAR LOST OF THE THE NORTH 117
RESOURCE PROCEDURE YEAR USE.

NUMBER OF SPACES PROPOSED BEBUSE OS TOTAL NUMBER OF SPACES REQUIRED OF

TO MAKE BOY STREETS AND CONCESSORS SANCES ON SENTENCE MAKEN

LISTH ST - REQUIRED: N/A PROJECT 1.33 EF N/CA PROJE

ADDITIONAL LANGGCAPE AREAS PEQUIPED (IF ANY): A SCREENING FENCE NO LESS THAN 6" IN HEIGHT SHA BE PROVIDED ALONG THE PROPERTY LANE OF THE ALAMEETH RESIDENTIAL DISTRICT.

> TRASH, MECHANICAL AND EQUIPMENT AREAC SHALL E SCREENED FROM THE GROUND LEVEL VIEW FROM

CORENC HOOK FOR PARKING AREA!

WHE WINN SO STOT OF RESERVOIRS, CHIEF WINNS AS FEET OF COURS SOURCE OF THE SIGNEY 117 FEET OF THE PRINCIPLES LINE UNIT OF LEST LESS ACCESSION A PAR LIGHT SEMENTS WINNER AS CT IS THE OUT BRUNCHES OF THE PROPERTY LINES AND A OF EAST

HEGHT PHIPOSOS IN FEET



STANDARD 12900-RIGHT CHAMFER DRIVE-THRU
STORE NUMBER: 10976
NEC - E 15TH ST. A S UTICA AVE. TULSA, OKLAHOMA
PROJECT TYPE: NEW STORE DEAL TYPE: FEE POR SERVICE
CS PROJECT NUMBER: 87346

ARCHITECT OF RECORD

GENESIS DESIGN GROUP, INC 421 W HARWOOD ROAD SUITE 100 HURST, TEXAS 76054 TQ. (817) 285-7444 FAX (817) 285-7318







SEAL:			

REV	ISIONS:		
Ξ			
-			
-			
_			
CVS	PROJECT	MANAGER	T. MARTIN

VS PROJECT	MAN	AGER	Τ,	MARTI
RAWING BY:			M.	PITT:
ATE:	6	осто	BER	2015
OR NUMBER				10/1

PUD SITE PLAN

SHEET NUMBER:

1 OF 1

COMMENTS: NOT RELEASED FOR CONSTRUCTION

12.0	T ALCO I	EGETTEEN PROJECT	E CARRESTON OF THE STATE OF THE	T 07127 TED 7012	The second state of	CONTRACTOR	1220720
TT	SYM	BOTANICAL NAME	COMMON NAME	DISTALLED SIZE	SPACING	CONDITION	REMARKS
	TREES:						
4		ANCIANCHER + ERHOFLOW WITHIN BRILLINGS	NUMBER BRITTINGS, PERMITTERS.	2" - 2-1/2" 4 / # - 10 41	AZ THEMU	MIS/COST	SHOLE TRUNK, FILL HERD
1	-	CERCO CANDONS INS. TOYONG OKLAHOW	DCNON, SIDNE	1-2-1/1 2/1-121	AS SHEWN	set/con	SWELT TRUME, FULL HEAD
10	4	TOXAN SCHOOL WISHING!	WUNDERO' TELEDIA	2 - 3-1/5 0 / 15 - 14 HT	ed thom	BHEVDON!	PULL HERE, MICHORNO
	SHRUBS	Y					
**	0	BUILS SHOW WIR, HISULANS "WHITEKINGTO"	WHITHOUTH PORTOD	Hr 11, HL \ 2 de:	36, 0'0	MES/CONT	TUD, HOCK SWEDSH CRONTH
17	0	ITTEX CUEMIN JOIN WINCY.	JOIN MONEY, WANNESS, HOUSE	30" - 30" HT / 5 DK.	M" 0.0	tele/cont	FULL HOCK UNFORM GROWTH
3	50	ADMITTALS CHARGES THUS POINT	BUSPONT DHRESE AMPER	F - F 10	36" G.C.	ded/corr	FILL MODE, UNITED STORTS
115	0	FORGACIATIVE CHINGNOS JACHOS, MATSHAIL	PURPLE PRICE LONGREPALEM	12" - 12" HT / 3 SK	36" 0.0.	CONF	RIGHTON, UNITED STORTH
	GROUND	COVER					
No.	0000000	Culdoon Exchilor Jisson 418,	TURY THE THEIR STE SERVICE SEE	50.0 500	AL SHOWN	TIAL/YOU	MEET HEET & MOTHER DROWNS
60	7777	ALIEN REPTING TERROLINGY DUSW"	WHEN'T GOT OWN! BOJ	E = /10	3€ 0€	cost	FOLL HOSE, CHECKING SHOWTH
M	****	4" MOREW OF THEFTON AMERICAN MUCH			-	-	



RAISED PLANTER SECTION AND PLANTING DETAIL SCALE HTS





STANDARD 12900-RIGHT CHAMFER DRIVE-THRU STORE NUMBER: 10976 NEC - E 15TH ST. & S UTECH AVE. TURSH, OFFLANDING PROJECT TYPE: NEW STORE DEAL TYPE: FEE FOR SERVICE

CS PROJECT NUMBER: 87346 ARCHITECT OF RECORD

GENESIS DESIGN GROUP, INC. GENESIS DESIGN GROUP, SUITE 100 HURST, TEKAS 75054 TEL (817) 265-7444 FAX (817) 265-7318







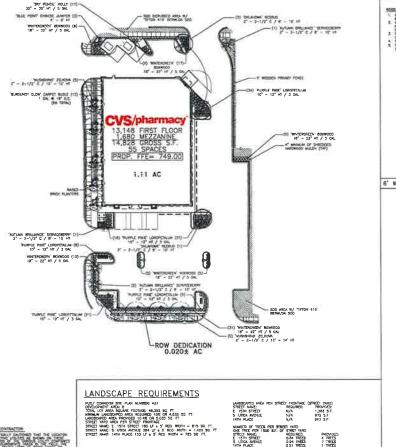
DRA	WING	BY:		N.	6. PITTS
CVS	PRO	JECT	MANAGER:	Τ.	MARTIN
-		-		-	
-	-	-		-	_
-	_	_		-	

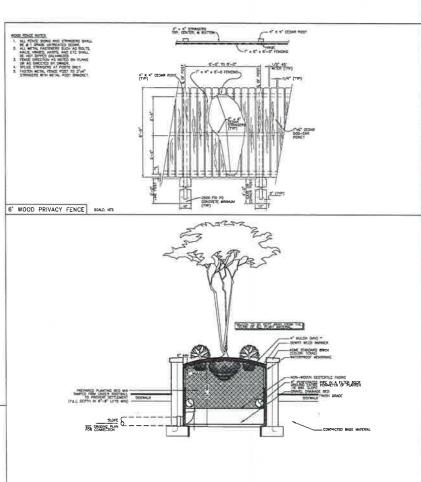
DATE:	6	OCTOBER	2015
JOB NUMBER:			N/A
PLA	ī	<u> ITIN</u>	<u>IG</u>

REVISIONS:


01 OF 01

COMMENTS: NOT HELEASED FOR CONSTRUCTION






æ.sl



FREESTANDING SIGNS



SITE RISK ASSESSMENT

- 1. Zoned CS
- 2. Allowed (1) freestanding sign 2 s/f per lineal ft of frontage or (2) Freestanding signs 1 s/f per lineal foot of
- 3. 10' set back from freeway or right of way
- 4. All location of signs are temporary until all easements have been identified and spacing is available
- 5. EMB allowed; can not be located within 50' of a signalized intersection and 20' of a street within 200' of a
- 6. EMB allowed & proposed through PUD Amendment per Don Fizer

DIRECTIONAL SIGNS



COLONIAL WHITE

CVS & ANCILLARY CHAN. LTRS



B'-4 15/16" Drive-Thru Note: channel letters have CVS pharmacy 14'-5 15/16" red Inm caps

DRIVE-THRU CANOPY FACES 37-5 3/4"

¥

C E Ω 3

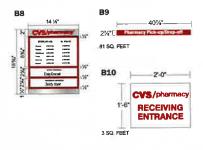


WALL PLAQUES & ALUM. PANELS

4 T H P L.

CVS/pharmacy 12,900 TYPE A 55 SPACES ROP, FFE= 749.00

E 15TH ST



"THIS SIGN IS INTENDED TO BE INSTALLED IN ACCORDANCE WITH THE REQUIREMENTS OF ARTICLE 600 OF THE NATIONAL ELECTRICAL CODE AND/OR OTHER APPLICABLE LOCAL CODES. THIS INCLIDES PROPER GROUNDING AND BOMBING OF THE SIGN."

CVS# 10976: 15th St & Utica Ave (NEC) Tulsa, OK 74104, CS# 87346

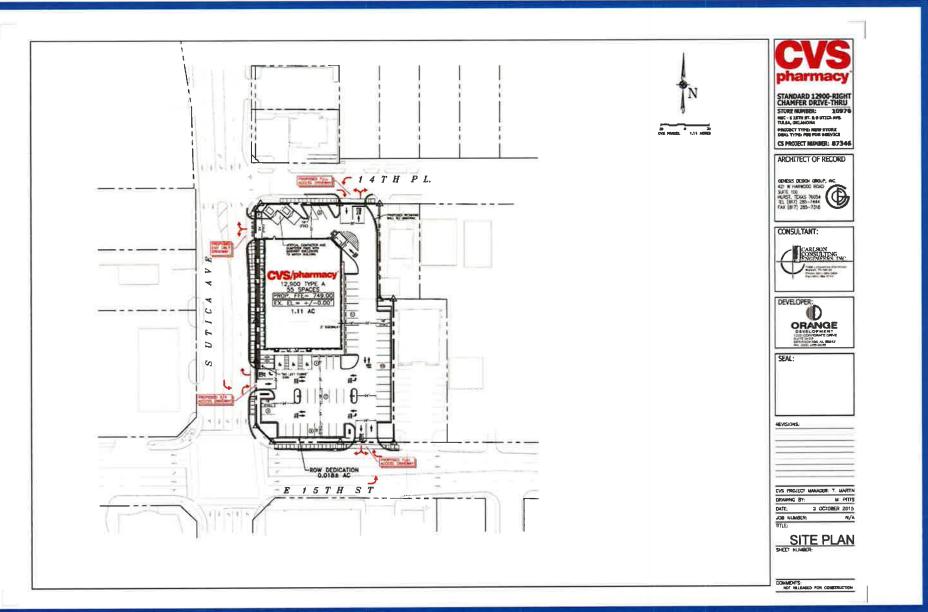




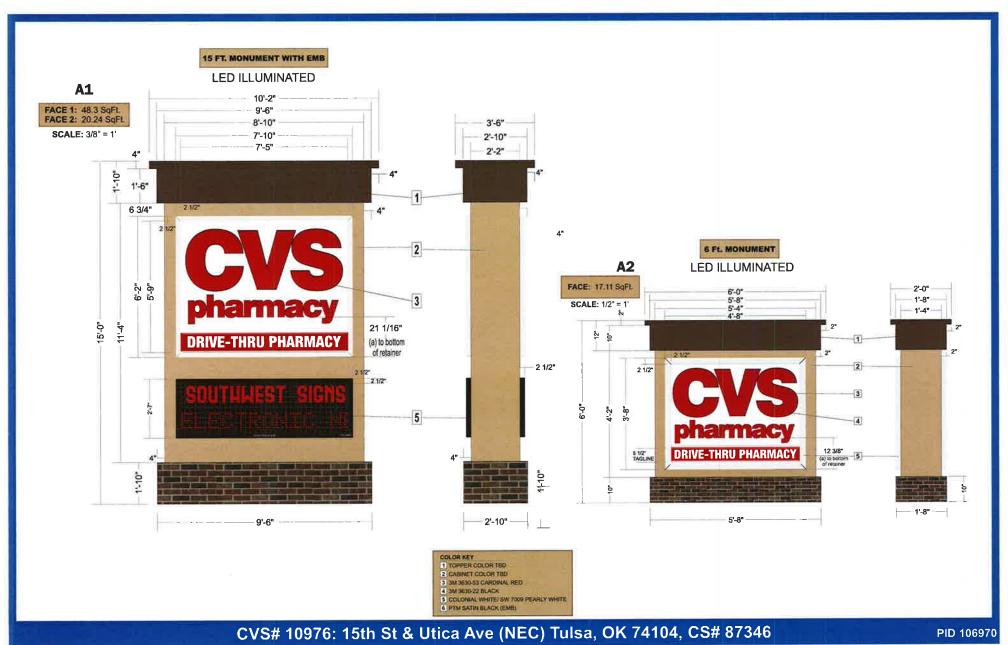


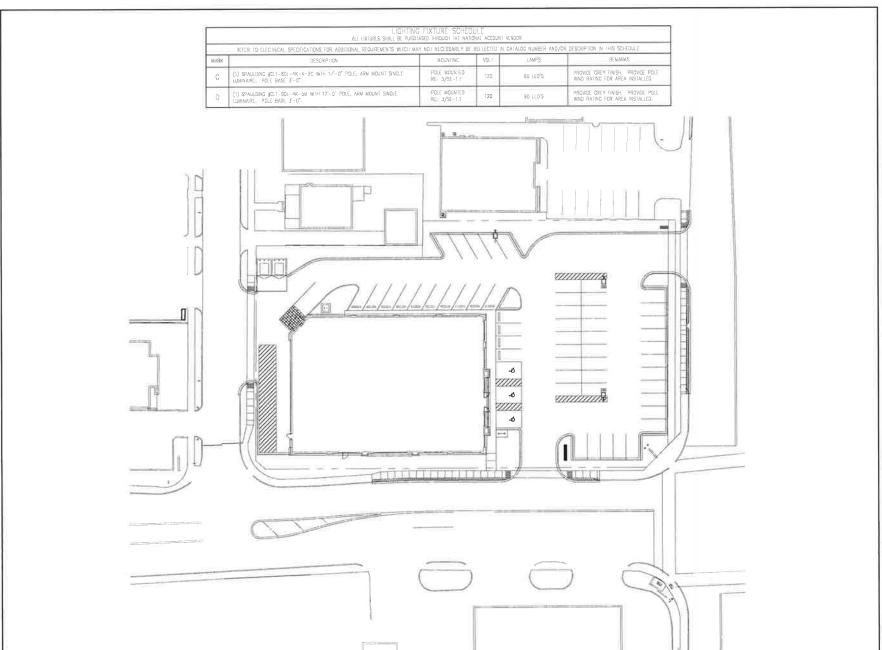


CVS# 10976: 15th St & Utica Ave (NEC) Tulsa, OK 74104, CS# 87346



CVS# 10976: 15th St & Utica Ave (NEC) Tulsa, OK 74104, CS# 87346







SOUTHERN 13,225-LEFT CHAMFER DRIVE-THRU

STORE NUMBER:

NEC - E 15th ST & S UTICA AVE TULSA, OKLAHOWA PROJECT TYPE NEW ST DEAL TYPE FEE FOR SEE

NEW STORE FEE FOR SERVICE

CS PROJECT NUMBER: 87346

ARCHITECT OF RECORD

GENESIS DESIGN GROUP, INC. 421 W HARWOOD ROAD

HURST, TEXAS 76054 TEL (817) 285-7444 FAX (817) 285-7318

STRUCTURAL ENGINEER:

ITUNIT & JOINER, INC 1825 MARKET CENTER ELV2 STE 620 DALLAS, IEXAS 78735 TEL (214) 760-7000 FAX (214) 760-7050



10976

MEP ENGINEER:

DON PENN 635 WESTPORT PARKWAY, STE 300 GRAPEVINE, TX 76051 TLE (817) 410-2858 FAX (817) 251-8411 dp

DEVELOPER:

ORANCE DEVELOPMENT, INC. 1200 CORPORATE DRIVE SUITE C-50 BIRMINCHAM, AL 35242 TEL (205) 408-3443





REVISIONS


SEAL:

ORAWING BY 09/18/2015

SITE PLAN ELECTRICAL

3000000000

PREMINARY PROTOMETRIC







CVS/ PHARMACY NEC - 15TH ST. AND UTICA AVE. - TULSA, OK





CVS/PHARMACY NEC - 15TH ST. AND UTICA AVE, - TULSA, OK





CVS/ PHARMACY
NEC - 15TH ST. AND UTICA AVE. - TULSA, OK





CVS/ PHARMACY
NEC - 15TH ST. AND UTICA AVE. - TULSA, OK

From:

Ayschia [ayschia@gmail.com]

Sent:

Saturday, November 07, 2015 8:44 AM

To:

Huntsinger, Barbara

Cc:

esubmit

Subject:

Re: PUD437A

Thank you! I realized I mistakenly said 15th and Lewis. I'm aware this is 15th and Utica. Excuse my mistake. Thank you!

Sent from my iPhone so please excuse any spelling errors.

On Nov 5, 2015, at 4:44 PM, Huntsinger, Barbara
 Shuntsinger@incog.org> wrote:

Thank you, I will make this a part of our records for the TMAPC to review.

From: Ayschia Kuykendall [mailto:ayschia@gmail.com]

Sent: Thursday, November 05, 2015 4:39 PM

To: esubmit

Subject: PUD437A

Dear Planning Commission,

I wanted to let you know that as a homeowner of the Terrace Drive neighborhood I oppose the rezoning to allow CVS to build on the corner of 15th and Lewis. We are a quiet neighborhood with only one real street (between the access road and 15th) to walk up and down as a family or let our children ride their bikes. The addition of CVS will bring much unwanted traffic to our neighborhood as people visit the store and then from there most likely utilize our neighborhood road to then access the BA expressway. I think the large building and parking lot do not fit into our historic neighborhood. Additionally there are so many other pharmacies within walking distance. There is absolutely no reason to add one more plus the accompanying eyesore of a large parking lot. Please consider the children and families that live on our street and the historic nature of the area when making your decision. I'm not opposed to CVS in general but feel that this would be an inappropriate place for their expansion in an already saturated area.

Sincerely, Ayschia Kuykendall Resident, 2011 E. 14th Pl.

ayschia

We all blossom in the presence of one who sees the good in us and who can coax the best out of us. - Desmond Tutu

From:

Christopher Cox [chriscox1973@me.com]

Sent:

Friday, November 06, 2015 9:47 PM esubmit

To:

Subject:

Cvs at 15th and Utica

I totally support this development. I hope that you do not let a few neighbors stop what is best for the development of this area.

1

Sent from my iPhone

From:

Evan R. [ebrinok@gmail.com]

Sent:

Friday, November 06, 2015 3:48 PM

To: Subject:

esubmit PUD -437-A

Hello,

My name is Evan Reif and I own a home on 14th Place in the Terrace Drive addition. I'm writing to voice my concerns about the proposed rezoning for a CVS pharmacy on the NE corner of 15th and Utica.

With traffic at a standstill on Utica several times a day already, I would at a minimum like to see 14th PL dead ended at Utica. If not, people will in no time start using 14th Place, a quiet residential street, to cut through to CVS and to the Broken Arrow Expressway.

I'm not pleased with the CVS plans at all, because we have 5 pharmacies within a mile of this intersection. I know the Walgreen's at 15th and Utica has been robbed several times and it draws a sketchy crowd late at night. I don't think a 24/7 business of this type is a congruent addition to our quiet neighborhood. It's usually impossible for residents to stop this type of development it seems. though, so I would at least like to see it built in the least-intrusive way possible (dead ending the street - no access to CVS from 14th Place). That's the least that could be done.

I will be attending a meeting I was invited too with Councilman Ewing next week, and the hearing on the 18th.

Thank You, Evan Reif Terrace Drive Homeowner.

From:

LINDA MUMMEY [lindamummey@sbcglobal.net]

Sent:

Friday, November 06, 2015 9:10 AM

To:

esubmit

Subject:

Public Hearing, Case #PUD-437-A

Concerning the subject case, I have several concerns about a possible rezoning at the corner of 14th Place and the building of a CVS, as follows:

- 1) <u>Traffic is already seriously congested</u>. With three stop lights from 13th Street to 15th Street on Utica, traffic moves very slowly, not only at peak times but throughout the day. Also, Utica to Peoria on 15th Street is barely driveable. Of course there is also a lot of pedestrian traffic. It's surprising we don't have more hit and runs.
- 2) There are two drug stores half a mile south (Utica Square) and half a mile east (15th and Lewis) not to mention the drug stores at Reasors and others located at the hospitals. The economy may not support another drug store. How about one downtown near OSU Medical Center, perhaps in the Librarium after the main Library is finished?! Unfortunately I can picture another empty, vacant, overwhelming building in a couple of years on our beautiful corner.
- 3) This neighborhood is going through a renaissance. Many young people are interested in buying here, and over the last few years I've been pleased to see lots of baby swings and young children playing. This whole new neighborhood setting could be seriously damaged by a drug store on the corner. Crime will most likely increase, and certainly traffic will, even on our quiet street!
- 4) <u>This neighborhood is historic</u>. These are old, sturdy houses, mostly Craftsman style. My house is over 90 years old. The houses on 15th Street also tell an important story about Tulsa, and the one just east of the gas station on 15th and Utica is truly an architectural wonder. Really, are you planning to take that one?!

Many of my neighbors share these concerns. I hope you truly hear our concerns and discontinue the idea of rezoning for a CVS. There is too much destruction of Tulsa's history already.

Sincerely, Linda Saults Mummey 1731 E. 14th Place Tulsa, OK 74104 Phone (918) 744-4086

From:

Jeffrey Kuykendall [jkuykendall87@gmail.com] Thursday, November 05, 2015 4:47 PM

Sent:

To:

esubmit

Subject:

PUD437A

Dear Planning Commission,

I wanted to let you know that as a homeowner of the Terrace Drive neighborhood I oppose the rezoning to allow CVS to build on the corner of 15th and Lewis. I will be unable to make the meeting on the 18th but please know that I am one of many in our neighborhood who are against this possibility.

Sincerely, Jeff Kuykendall, Homeowner 2011 E. Pl.

Jeff K.

From:

Ayschia Kuykendall [ayschia@gmail.com]

Sent:

Thursday, November 05, 2015 4:39 PM

To: Subject:

esubmit PUD437A

Dear Planning Commission,

I wanted to let you know that as a homeowner of the Terrace Drive neighborhood I oppose the rezoning to allow CVS to build on the corner of 15th and Lewis. We are a quiet neighborhood with only one real street (between the access road and 15th) to walk up and down as a family or let our children ride their bikes. The addition of CVS will bring much unwanted traffic to our neighborhood as people visit the store and then from there most likely utilize our neighborhood road to then access the BA expressway. I think the large building and parking lot do not fit into our historic neighborhood. Additionally there are so many other pharmacies within walking distance. There is absolutely no reason to add one more plus the accompanying eyesore of a large parking lot. Please consider the children and families that live on our street and the historic nature of the area when making your decision. I'm not opposed to CVS in general but feel that this would be an inappropriate place for their expansion in an already saturated area.

Sincerely, Ayschia Kuykendall Resident, 2011 E. 14th Pl.

ayschia

We all blossom in the presence of one who sees the good in us and who can coax the best out of us. - Desmond Tutu



Feet 0 200 400





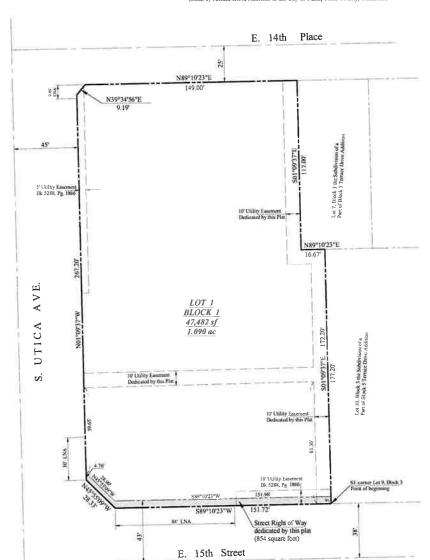
Note: Graphic overlays may not precisely align with physical features on the ground.

Aerial Photo Date: March 2014

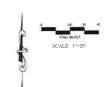


PLAT NO.

A replat of part of Lot Fourteen (14), Block Five (5), Terrace Drive Addition to the City of Tulsa, and all of Lots Eight (8) and Nine (9), Block Three (3) of the Subdivision of a Part of Block 5, Terrace Drive Addition to the City of Tulsa, Tulsa County, Oklahomu



PLAY DOUNDARY DISCRIPTION





FINAL PLAT ENDORSEMENT OF APPROVAL TMAPC/INCOG CHYDIOLOGIA MAYER ATTEST CITY CLERK CITY ATTOMNEY

Owner NE 15th and Uties, LLC

Engineer David Barnett, El Carls on Codesilling Engineer 7068 Ledgestone Commons Banton, TN 38133 (901) 384 0404



3214 N.W. AVIGNON WAY, SUITE 4 BENTONVILLE, AR 72712 479.484.8850 | OFFICE 479.484.9040 | FAX

rdayron@ozarkovil.com Oklehoma Centificate of Authorization

BOME FYOR	
DEARNIE NO	DAYE Smiles 21. July
PERSONA PROCESS	DAMPELSO SISSE
CHECKBERT NO.	WHAT I W T

TMAPC Staff Report November 18, 2015

Admiral Place Community Development Project Plan

Item for consideration: Adopt a resolution of the Tulsa Metropolitan Area Planning Commission recommending approval and adoption by the City of Tulsa of the Admiral Place Community Development Project Plan subject to the amendment of the Comprehensive Plan contemplated in the Admiral Place Community Development Project Plan.

I. Background: As defined by the Tulsa Comprehensive Plan, a Tax Increment Financing District (TIF) is "a redevelopment tool used to provide dedicated funding within well-defined districts for public investments such as infrastructure improvements, by capturing the future increase in tax revenue generated by appreciation in property values as a result of those improvements." The Admiral Place Community Development Project is a "sales tax only" TIF.

II. Development or Redevelopment Using Tax Increment Financing

The Oklahoma Constitution authorizes special financing tools to assist with the development or redevelopment of areas determined by a city, town, or county to be unproductive, undeveloped, underdeveloped, or blighted. The Local Development Act provides those tools and guidelines limiting their use to areas where investment, development, and economic growth are difficult but possible if the Act is used.

One of the Act's tools is tax increment financing, which allows a city, town or county to direct the apportionment of an increment of certain local taxes and fees to finance public project costs in order to stimulate development in the defined area. The sales tax increment is the portion of sales taxes collected each year that are generated by the project(s) in the increment district, as determined by a formula approved by the governing body. The increment district is established by the development and approval of a project plan, which specifies the project area, the boundaries of the increment district, the objectives for the project area, the activities to be carried out in furtherance of those objectives, and the costs.

Increment districts have been validated by court proceedings involving two increment districts in Oklahoma City (for economic development projects at the Oklahoma Health Center and for the Downtown/MAPS project) and the increment district in Guymon (for the Guymon-Seaboard Economic Development project).

III. Steps for Considering and Creating a Sales Tax Increment District

The governing body passes a resolution establishing a review committee and appoints its representative. The review committee consists of (1) a representative of the governing body, to serve as chairperson; (2) a representative of the Planning Commission; and (3) three members representing the public at-large and selected by the other committee members from a list of seven names submitted by the chairperson of the review committee. At least one of the at-large members must be a representative of the business community in the city, town, or county considering the project plan. If the project plan is primarily for a retail development, the business community representative must be a representative of a retail organization or a retailer.

The review committee elects the at-large members, studies the proposed project and makes findings on the eligibility of the proposed project area and increment district, makes a finding on financial impact of the proposed plan and project upon the affected taxing jurisdiction and business activities in the proposed district, and makes a recommendation regarding approval of the project plan. Its recommendation must include the analysis used to project revenues over the life of the project plan, the effect on the taxing entity, and the appropriateness of the approval of the project plan.

The Planning Commission determines whether the proposed project plan conforms with the comprehensive (master) plan and makes a recommendation regarding approval of the proposed project plan.

The governing body must hold two public hearings before adoption of a project plan — one to provide information and to answer questions and a second to give interested persons the opportunity to express their views on the proposed plan. The governing body considers the findings and recommendation of the review committee and the resolution and recommendation of the planning commission. The governing body makes the final determination that the proposed increment district meets the eligibility criteria of the statute, including that the project area is an enterprise area, a historic preservation area, or a reinvestment area. The governing body makes the finding that the improvement of the area is likely to enhance the value of other real property in the area and to promote the general public interest and adopts an ordinance (or resolution) approving the project and establishing the increment district.

IV. Staff Review of the Admiral Place Community Development Project Plan for Conformance with the Tulsa Comprehensive Plan

Prior to submittal to City Council, the TMAPC is asked to review the Project Plan and adopt a resolution stating that the plan is in conformance with the adopted Tulsa Comprehensive Plan. Staff analysis will focus on three aspects of the Tulsa Comprehensive Plan:

- Major Street and Highway Plan
- Land Use Map
- Economic Development Priorities

A. Major Street and Highway Plan

Below is an excerpt from the Major Street and Highway Plan (MSHP) showing MSHP classification and City of Tulsa Street designations in this area.



11.18.15

City of Tulsa
Admiral Place Community Development Project Plan

The proposed Project Plan is generally bordered by E. Admiral Place and Interstate-44 to the north. Interstate-44 has an MSHP designation of freeway and E. Admiral Place is designated as a Secondary Arterial. The Project Plan supports a collector road as shown on the MSHP, to allow traffic to access S. 145th E. Ave., which is classified as a Primary Arterial.

B. Land Use Map

11.18.15

The **existing** land use designations in the Project Plan area are *Town Center, Employment, New Neighborhood* and *Parks and Open Space*.

- Town Centers are medium-scale, one to five story mixed-use areas intended to serve a larger area of neighborhoods than Neighborhood centers, with retail, dining, and services and employment. They can include apartments, condominiums, and townhouses with small lot single family homes at the edges. A Town Center also may contain offices that employ nearby residents. Town Centers also serve as the main transit hub for surrounding neighborhoods, and can include plazas and squares for markets and events. These are pedestrian-oriented centers designed so visitors can park once and walk to number of destinations.
- Employment areas contain office, warehousing, light manufacturing and high tech uses such as clean manufacturing or information technology. Sometimes big-box retail or warehouse retail clubs are found in these areas. These areas are distinguished from mixed use centers in that they have few residences and typically have more extensive commercial activity. Employment areas require access to major arterials or interstates. Those areas, with manufacturing and warehousing uses must be able to accommodate extensive truck traffic, and rail in some instances. Due to the special transportation requirements of these districts, attention to design, screening and open space buffering is necessary when employment districts are near other districts that include moderate residential use.
- New Neighborhoods are intended for new communities developed on vacant land. These neighborhoods are comprised primarily of single-family homes on a range of lot sizes, but can include townhouses and low-rise apartments or condominiums. These areas should be designed to meet high standards of internal and external connectivity, and shall be paired with an existing or new Neighborhood or Town Center.
- Parks and Open Space are areas to be protected and promoted through the targeted investments, public private partnerships, and policy changes identified in the Parks, Trails, and Open Space chapter. Zoning and other enforcement mechanisms will assure that recommendations are implemented. No park and/or open space exists alone: they should be understood as forming a network, connected by green infrastructure, a transportation system, and a trail system. Parks and open space should be connected with nearby institutions, such as schools or hospitals, if possible.

Given the regional nature of the proposed Project Plan, the most appropriate land use designation for this area is Regional Center.

 Regional Centers are mid-rise mixed-use areas for largescale employment, retail, and civic or educational uses. These areas attract workers and visitors from around the region and are key transit hubs; station areas can include housing, retail, entertainment, and other amenities. Automobile parking is provided on-street and in shared lots. Most Regional Centers include a parking management district.

If this area developed in a smaller scale incremental approach, as was originally anticipated in the Comprehensive Plan, the land use designations could be appropriate for a majority of the proposed uses. However, the regional nature of the retail center, regional detention facility and other public improvements warrant consideration of the Regional Center land use designation. Staff anticipates that City will initiate such a Comprehensive Plan amendment to facilitate the scale and scope of the Project Plan.

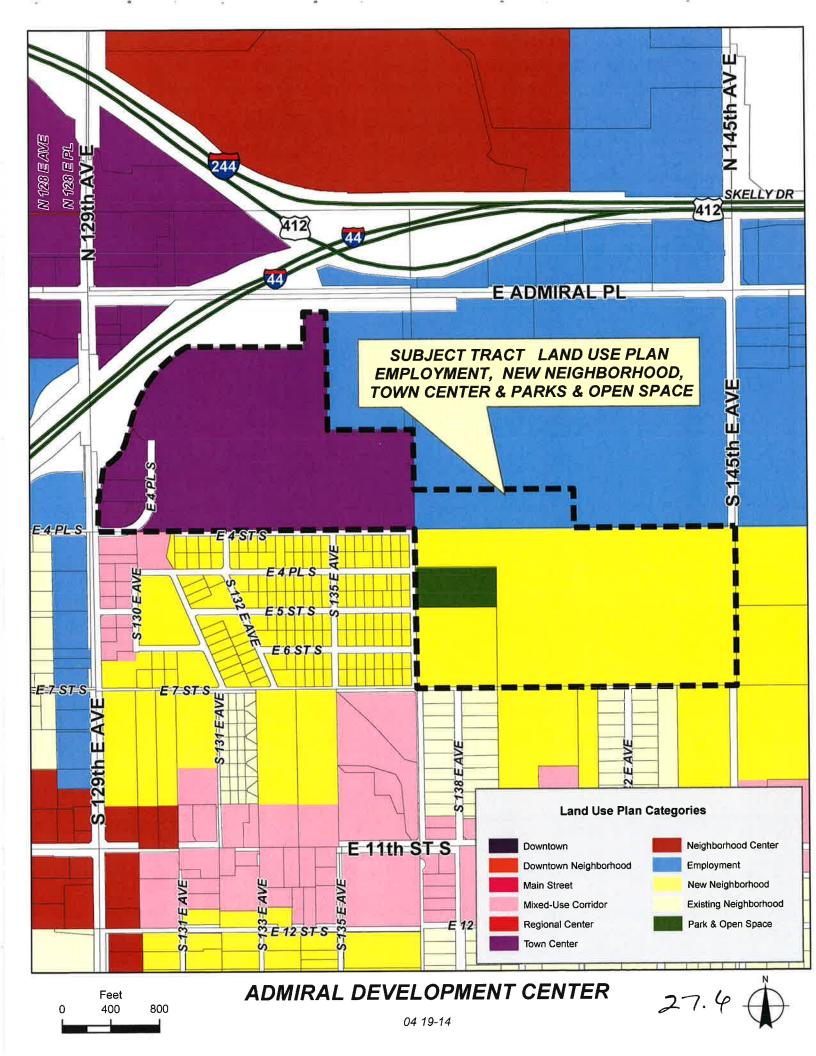
C. Economic Development Priorities

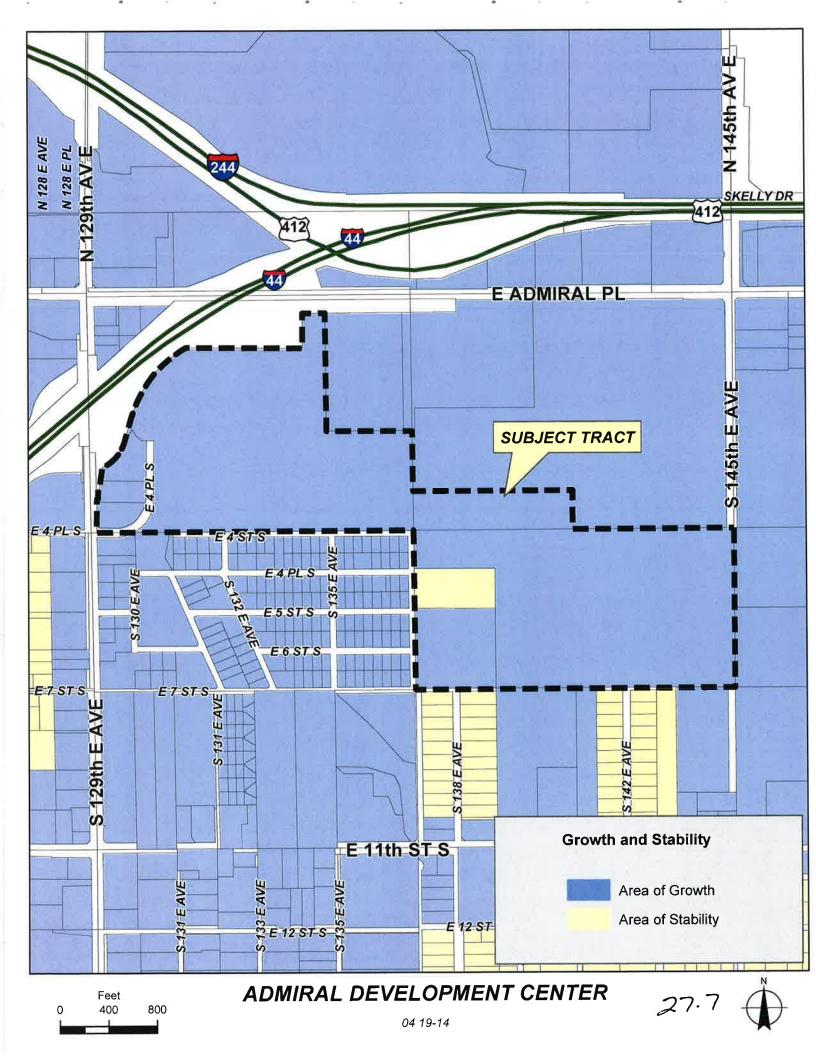
The Comprehensive Plan states that an Economic Development Priority is to have "regional centers that provide ideal opportunities for a high concentration of commercial and retail employers." (Comprehensive Plan, p. ED-12) The priority is further described as "Employers and residents in these centers are also offered opportunities for shopping, dining, entertainment and other services. As more people work and live in them, additional services are provided and these centers, will become even more desirable places to live, contributing to a vibrant urban economy and environment." (Comprehensive Plan, p. ED-13)

Staff recommendation: Approval of the Admiral Place Community Development Project Plan, finding it to be in conformance with the Tulsa Comprehensive Plan, subject to the Comprehensive Plan amendment as contemplated in the Project Plan.

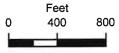
Attachments:

- Land Use Map
- Stability and Growth Map
- Zoning Map
- Aerial Map
- Proposed Admiral Place Community Development Project Plan Increment District No. 7,
 City of Tulsa







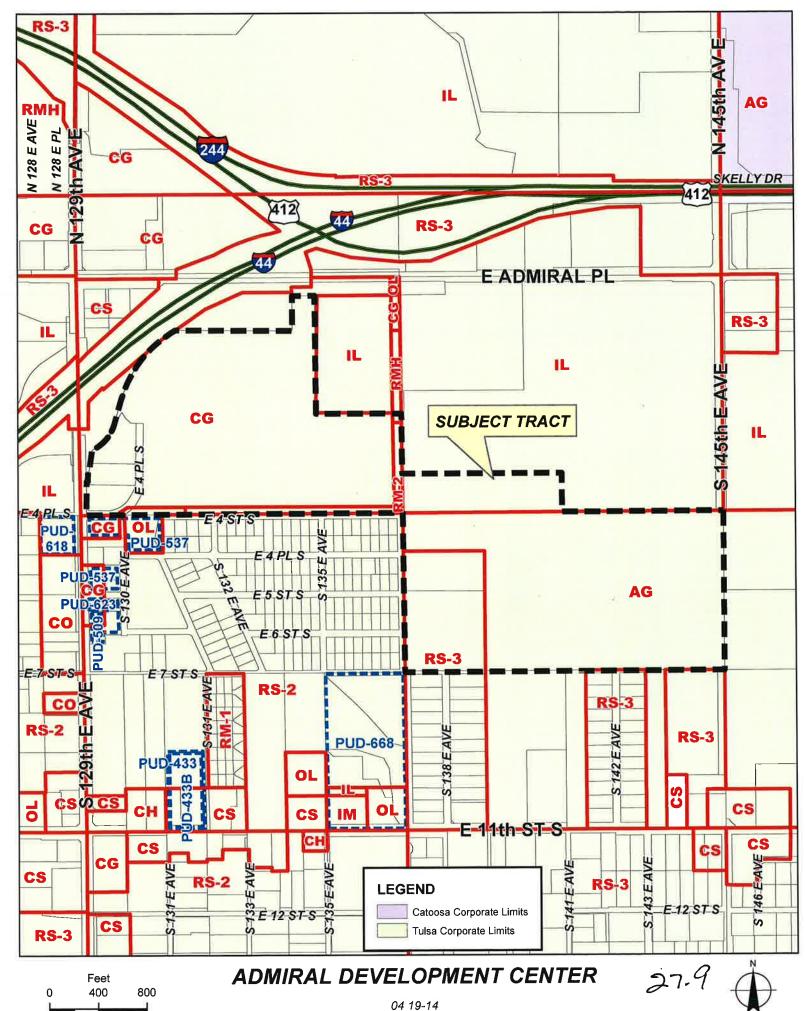


ADMIRAL DEVELOPMENT CENTER



🛮 Subject

Tract



Adopted	

ADMIRAL PLACE COMMUNITY DEVELOPMENT PROJECT PLAN INCREMENT DISTRICT NO. 7, CITY OF TULSA

PREPARED BY:

THE CITY OF TULSA, OKLAHOMA



WITH THE ASSISTANCE OF:

CENTER FOR ECONOMIC DEVELOPMENT LAW 301 North Harvey, Suite 100 Oklahoma City, Oklahoma 73102 (405) 232-4606

econlaw@econlaw.com

ADMIRAL PLACE COMMUNITY DEVELOPMENT PROJECT PLAN

I. INTRODUCTION

The Admiral Place Community Development Project Plan is a project plan as defined under the Oklahoma Local Development Act, 62 O.S. §850, et seq., and is referred to here as the "Project Plan." The project is being undertaken by the City of Tulsa, Oklahoma ("City") in order to develop approximately 50 acres located in the eastern part of Tulsa, achieve the City's development objectives, improve the quality of life for its citizens, stimulate private investment, and enhance the tax base. At the heart of this project is the development of a regional retail outlet shopping center of approximately 350,000 square feet and public infrastructure improvements necessary to such development, including a regional detention facility. A key component of the Project Plan is the encouragement of private developments that improve the quality of life for the residents of Tulsa. This Project Plan is a critical element in fostering public-private partnerships to create the type of development that the City seeks but can achieve only by means of the financing tools available under the Oklahoma Local Development Act.

An increment district provides funding for public sector costs to stimulate private commercial development and provide improvements to and beautification of the area in order to create the high-quality development that the City contemplates. The project will be financed from a combination of public and private sources, including apportionment of sales tax increments from Increment District No. 7, City of Tulsa.

II. BOUNDARIES OF PROJECT AREA AND INCREMENT DISTRICT

The Project Area is the area in which project activities will take place. The Increment District is designated Increment District No. 7, City of Tulsa, and is the area from which the increment is generated. The Project Area and Increment District are generally located southeast of the intersection of I-44 and Admiral Place. The Project Area and Increment District boundaries are depicted on Exhibit A. The Project Area boundaries are described on Exhibit B. The Increment District boundaries are described on Exhibit C.

III. ELIGIBILITY OF PROJECT AREA

The Project Area is an enterprise area. It lies within an enterprise zone, designated by the Oklahoma Department of Commerce to be in a disadvantaged portion of the City of Tulsa. Investment, development, and economic growth in the area are difficult, but possible if the provisions of the Local Development Act are used. The Project Area is unproductive, undeveloped, underdeveloped, or blighted within the meaning of Article 10, §6C of the Oklahoma Constitution, and suffers from conditions inhibiting development.

IV. OBJECTIVES

The principal objectives of the project and Increment District No. 7 are:

- A. To preserve and enhance the tax base and make possible investment, development, and economic growth that would otherwise be difficult without the project and the apportionment of incremental sales tax revenues.
- B. To stimulate private commitments to invest in and develop the Project Area.
- C. To create an attractive, high-quality, and viable retail and commercial center to attract residents and visitors from the region.
- D. To provide a needed public benefit through the construction of a regional detention facility and other public improvements.

V. STATEMENT OF PRINCIPAL ACTIONS

Implementation actions for the project, including all necessary, appropriate and supportive steps, will consist principally of the following:

- A. Project planning, design and approval.
- B. Construction of a regional detention facility and construction and/or repair of public improvements, streets, streetscapes, utilities and other public infrastructure and facilities.
- C. Landscape and streetscape improvements, including lighting, signage, and sidewalks, and park or park-like elements.
- Development of an approximately 350,000 square feet regional retail outlet shopping center, as well as restaurants, hotels, and additional retail.

VI. ESTABLISHMENT OF INCREMENT DISTRICT NO. 7, CITY OF TULSA

- A. This Project Plan creates Increment District No. 7, City of Tulsa, a sales tax increment district.
- B. The sales tax increment is a portion of the City's sales tax attributable to investment and development within Increment District No. 7. The sales tax increment shall be two and one tenths percent (2.1%) of the gross proceeds or gross receipts derived from all sales in Increment District No. 7 that are taxable under the sales tax code of Oklahoma (including any and all amendments thereto and revisions thereof), regardless of whether the City modifies its sales tax rates.
- C. The increment of the sales taxes generated by Increment District No. 7 may be used to pay Project Costs authorized by Section VIII of this Project Plan for a period not to exceed twenty-five (25) fiscal years from the effective date of Increment District No. 7, as provided by law, or the period required for payment of the Project Costs authorized by Section VIII, whichever is less. During the period of apportionment, the sales tax apportionment fund (1) shall be available to pay Project Costs

under Section VIII, (2) shall constitute special funds of the City, or, at the direction of the City, the Tulsa Industrial Authority, a public trust, or another public entity designated by the City, and (3) shall not be subject to annual appropriation as a part of the general fund of the City.

VII. PROJECT AND INCREMENT DISTRICT AUTHORIZATIONS

- A. The City is designated and authorized as the principal public entity to carry out and administer the provisions of this Project Plan and to exercise all powers necessary or appropriate thereto as provided in the Oklahoma Local Development Act, 62 O.S. §854.
- В. The Tulsa Industrial Authority (TIA), or another public entity designated by the City pursuant to Section VI, is authorized and designated to carry out those provisions of the project related to issuance of bonds or notes as provided in Sections 854(B) and 863 of the Oklahoma Local Development Act, subject to approval of the governing body of the City of any specific notes or bonds. TIA is authorized to assist in carrying out this Project Plan and to exercise all powers necessary or appropriate thereto pursuant to Section 854 of the Oklahoma Local Development Act, except for approval of this Project Plan and those powers enumerated in paragraphs 1, 2, 3, 4, 7, 13 and 16 of Section 854. As a public entity designated by the City, TIA or another public entity designated by the City is authorized to: (1) issue tax apportionment bonds or notes, or both; (2) pledge revenues from current and future fiscal years to repayment; (3) incur Project Costs pursuant to Section VIII of this Project Plan; (4) provide funds to or reimburse the City for the payment of Project Costs and other costs incurred in support of the implementation of the project; and (5) incur the cost of issuance of bonds for payment of such costs and to accumulate appropriate reserves, if any, in connection with them. Project Costs shall mean (a) the public costs authorized to be paid pursuant to Section VIII of this Project Plan, and (b) costs necessary or appropriate to implement this Project Plan other than costs authorized by Section VIII, which may be authorized without amendment to this Project Plan.
- C. The City Manager, Jim Twombly, his successor in office, or his designee shall be the person in charge of implementation of the Project Plan in accordance with the provisions, authorizations, and respective delegations of responsibilities contained in this Project Plan. The City Manager, his successor in office, or his designee is authorized to empower one or more designees to exercise responsibilities in connection with project implementation.

VIII. BUDGET OF ESTIMATED PROJECT COSTS TO BE FINANCED BY TAXES APPORTIONED FROM INCREMENT DISTRICT NO. 7, CITY OF TULSA

A. The Project Costs will be financed by the apportionment of sales tax increments from Increment District No. 7. The Project Costs categories are:

Assistance in Development Financing

\$20,000,000.00

Assistance in Development Financing consists of public support provided to a private developer pursuant to a legally enforceable Development Agreement to ensure the delivery of the project, or specific portions thereof. The Development Agreement is anticipated to provide support for the following:

Regional Detention Facility	\$ 6,500,000.00
Public Infrastructure Improvements	\$ 4,500,000.00
Landscape and Streetscape Improvements	\$ 4,000,000.00
Public Improvements Contingency	\$ 1,000,000.00
Tenant Improvements and Recruitment	\$ 4,000,000.00

Project Preparation and Implementation \$ 200,000.00

TOTAL Project Costs

\$20,200,000.00

Plus financing costs, costs of issuance, necessary or appropriate reserves, and interest on repayment of Project Costs.

B. Additional costs necessary or appropriate to implement this Project Plan that are to be financed by other than apportioned sales tax increments may be approved by the City at any time. The provisions of this Section VIII are not a limitation on Project Costs to be financed by other than apportioned sales tax increments.

IX. FINANCING REVENUE SOURCES

A. Financing Authorizations.

The implementation of the Project Plan shall be financed in accordance with financial authorizations, including both fund and asset transfers, authorized from time to time by the City.

B. Financing Revenue Sources.

The revenue sources expected to finance Project Costs authorized by Section VIII are the portion of the increments attributable to investment and development within Increment District No. 7. Project Costs will be paid by the City and/or TIA.

C. Financial Reports and Audits.

The development activities undertaken by the City, pursuant to this Project Plan, shall be accounted for and reported by the appropriate and necessary annual fiscal year audits and reports.

D. Other Necessary and Supporting Costs.

TIA or another public entity designated by the City pursuant to Section VI, is authorized to issue bonds and notes and to apply for and obtain grants from other sources for costs incurred or to be incurred in connection with the project and the construction of improvements therein in addition to Project Costs to be financed pursuant to Section VIII.

X. PRIVATE AND PUBLIC INVESTMENTS EXPECTED FOR THE PROJECT

A. Private and Public Investments Expected from the project and Increment District No. 7.

4

The total estimated private investment for the retail outlet center is approximately \$95,000,000.00. There will likely be additional private investment within Increment District. These private investments are in addition to an estimated \$20,000,000.00 in aggregate public investment. Private investment in the area is expected to consist of new retail development and potentially office and hotel development. Public investment will include a regional detention facility, infrastructure improvements, and landscape and streetscape improvements.

B. Public Revenue Estimated to Accrue from the Project and Increment District No. 7.

The estimated incremental increases in sales tax revenue, which will serve as the revenue source for financing the Project Costs authorized by Section VIII, is the public revenue directly attributable to the project defined by establishment of Increment District No. 7. Both the City and the State will experience increases in sales tax revenues that are not a part of Increment District No. 7. Ad valorem taxing entities will experience additional revenues from increasing values of the Project Area and other property near and adjacent to the project.

Incremental sales tax revenues are estimated to range between \$2,000,000.00 annually in the near term and \$3,500,000.00 annually over the longer term. The development anticipated by the project will not result in a measurable increase in demand for services by or in costs to the City, the only affected taxing entity, whose public sector costs will be substantially defrayed from apportioned sales tax increments derived from the development. The economic benefits of the project for the City as the affected taxing jurisdiction indicate positive financial impacts for the community as a whole. The aggregate impacts on the City from implementation of the Project Plan are positive and include the achievement of the objectives set forth in Section IV.

XI. FINANCING PLAN

Private developers of the Project Area will be required to construct the necessary improvements for the project at their initial expense. It is anticipated that these costs will be incurred within a year or two after approval of the Project Plan. The tax increments generated by the sales from the private development in the Increment District will pay authorized Project Costs after they are incurred by the developer(s). Without the proposed project and assistance in development financing, development of this type and on this scale within the Project Area would not occur. Increments generated by Increment District No. 7 will provide the funding of Project Costs to be paid by the City and/or TIA. The financing of the projected private development in the area will be provided by private equity and private financing, secured by the private development.

XII. LAND USE

The property within the Increment District is currently undeveloped. Existing uses and conditions of real property and the few structures in the Project Area are shown on the attached Exhibit D. A map showing the proposed improvements to and proposed uses of the real property in the Increment District are shown on the attached Exhibit E. Implementation of the Project Plan requires proposed changes to the Tulsa Comprehensive Plan and zoning by the City of Tulsa. The land use in the

Comprehensive Plan for the Project Area will be amended to Regional Center as defined in the Comprehensive Plan. Zoning for the Project Area will be changed to Commercial Shopping, Commercial General, or other zoning appropriate for the development.

RESOLUTION NO.: 2710:943

RESOLUTION DETERMINING THAT THE ADMIRAL PLACE COMMUNITY DEVELOPMENT PROJECT PLAN IS IN CONFORMANCE WITH THE TULSA COMPREHENSIVE PLAN, SUBJECT TO AMENDMENT TO THE TULSA COMPREHENSIVE PLAN, AND RECOMMENDING TO THE CITY OF TULSA APPROVAL AND ADOPTION OF THE ADMIRAL PLACE COMMUNITY DEVELOPMENT PROJECT PLAN

WHEREAS, the City of Tulsa ("City") seeks to promote, revitalize, and generate development in order to retain and expand employment in the area, attract major investment, enhance the tax base, stimulate economic growth, improve the quality of life in Tulsa, and strengthen the community; and

WHEREAS, the City envisions the development of an area in the City, located southeast of the intersection of I-44 and Admiral Place, into a regional retail outlet shopping center; and

WHEREAS, economic development within the City will promote the public good, general welfare, economic security, and prosperity of the City and its inhabitants; and

WHEREAS, the Admiral Place Community Development Project Plan, attached hereto, is a project plan as defined under the Oklahoma Local Development Act, 62 O.S. §850, *et seq.*; and

WHEREAS, the provisions of the Oklahoma Local Development Act provide procedures for developing a qualified area such as the project area; and

WHEREAS, the Admiral Place Community Development Project Review Committee, including a representative of the Tulsa Metropolitan Area Planning Commission, has recommended the approval of the Admiral Place Community Development Project Plan; and

WHEREAS, the Tulsa Metropolitan Area Planning Commission has reviewed the Tulsa Comprehensive Plan and the Admiral Place Community Development Project Plan; and

WHEREAS, the Admiral Place Community Development Project Plan, consistent with the provisions of the Oklahoma Local Development Act, describes proposed changes to the Tulsa Comprehensive Plan and zoning by the City of Tulsa required to implement the Admiral Place Community Development Project Plan; and

WHEREAS, the proposed changes to the Tulsa Comprehensive Plan amend the land use of the project area to Regional Center as defined in the Tulsa Comprehensive Plan; and

WHEREAS, the proposed changes to zoning amend the zoning of the project area to Commercial Shopping, Commercial General, or other zoning appropriate for the development contemplated in the Admiral Place Community Development Project Plan; and

WHEREAS, the Admiral Place Community Development Project Plan is appropriate and desirable in order to support efforts to achieve the objectives of the Tulsa Comprehensive Plan, subject to the amendment to the Tulsa Comprehensive Plan contemplated in the Admiral Place Community Development Project Plan; and

WHEREAS, the Tulsa Metropolitan Area Planning Commission finds it appropriate and desirable to recommend to the City Council of the City that it approve and adopt the Admiral Place Community Development Project Plan.

NOW, THEREFORE, BE IT RESOLVED BY THE TULSA METROPOLITAN AREA PLANNING COMMISSION:

- 1. The Admiral Place Community Development Project Plan is hereby declared to be in conformance with the Tulsa Comprehensive Plan, subject to amendment to the Tulsa Comprehensive Plan as contemplated in the Admiral Place Community Development Project Plan.
- 2. Amendments to the Tulsa Comprehensive Plan and zoning of the City of Tulsa as contemplated by the Admiral Place Community Development Project Plan shall be considered upon appropriate submission.
- 3. The Admiral Place Community Development Project Plan is determined to be desirable.
- 4. Recommendation is hereby made to the City Council of the City of Tulsa that it approve and adopt the Admiral Place Community Development Project Plan.

PASSED AND APPROVED this ____ day of November, 2015.

	Chairperson	
ATTEST:		
Secretary		